BOARD MEETING DATE: May 5, 2023 AGENDA NO. 18

REPORT: Mobile Source Committee

SYNOPSIS: The Mobile Source Committee held a meeting on Friday,

April 21, 2023. The following is a summary of the meeting.

#### **RECOMMENDED ACTION:**

Receive and file.

Gideon Kracov, Chair Mobile Source Committee

SLR:ja

#### **Committee Members**

Present: Board Member Gideon Kracov/Chair

Mayor Larry McCallon Supervisor Holly J. Mitchell Supervisor V. Manuel Perez Council Member Nithya Raman Council Member Carlos Rodriguez

Absent: None

#### Call to Order

Chair Kracov called the meeting to order at 9:00 a.m.

For additional details of the Mobile Source Committee Meeting, please refer to the Webcast.

#### **ROLL CALL**

#### **INFORMATIONAL ITEM:**

#### 1. Update on Indirect Source Rules

Ian MacMillan, Assistant Deputy Executive Officer/Planning, Rule Development, and Implementation, provided a status update on Proposed Rule 2304 – Indirect Source Rule for Commercial Marine Ports and Proposed Rule 2306 – Indirect Source Rule for New International Rail Yards.

Mayor McCallon expressed concern over the proposed Colton intermodal rail yard on the inland communities already affected by existing rail yards. He shared that the High-Speed Rail Authority may be considering alternatives to the inclusion of the Colton component as part of the proposed Los Angeles-Anaheim section project. For additional details, please refer to the <u>Webcast</u> beginning at 21:57.

Mayor McCallon, Councilmember Rodriguez, Chair Kracov, Councilmember Raman, and Supervisor Perez inquired about staff's engagement with the railroad industry and the status of a potential MOU with the railroads. Some Committee Members expressed potential interest in the MOU approach if it can achieve similar emission reductions as projected for Proposed Rule 2306. Mr. MacMillan responded that the railroads have not provided specific feedback on the proposed rule provisions. Regarding any potential MOU, he stated that a substantial offer from the railroads will be necessary for regional attainment and community health needs, and staff are waiting to hear back from the railroads following initial meetings. Susan Nakamura, Chief Operating Officer, added that an MOU would need to go through a public process to receive feedback from all stakeholders. For additional details, please refer to the Webcast beginning at 23:10.

Councilmember Rodriguez expressed concern over grid reliability and asked that Proposed Rule 2306 considers hydrogen fueling in conjunction with battery charging infrastructure. He requested that staff work with the utilities and include in the staff report detailed components required to build out zero-emission charging infrastructure. For additional details, please refer to the <u>Webcast</u> beginning at 25:34.

Supervisor Mitchell supported the recommended removal of emission reduction banking provisions. She asked staff to explore other mechanisms to incentivize early adoption of emission reduction technologies. For additional details, please refer to the <u>Webcast</u> beginning at 37:13.

Chair Kracov invited railroad representatives to participate in the next Committee meeting. He requested that staff report back on the detailed rule design for Proposed Rule 2304. He and Supervisor Mitchell also requested that staff report back on how both proposed rules can achieve enforceable and quantifiable emission reductions beyond the State Implementation Plan commitments. Chair Kracov further emphasized the need to coordinate with CARB on the related State regulations. He expressed interest in how staff is going to set any reduction cap and what metrics will be used to determine the existing baseline cap. He also asked that staff consider making terminal operators directly responsible for compliance with the proposed rule. For additional details, please refer to the Webcast beginning at 39:11.

Yasmine Angelides and Fernando Gaytan, EarthJustice; Yassi Kavezade, Angie Balderas, and LB Gonzalezruiz, Sierra Club; Chris Chavez, Coalition for Clean Air; Jan Victor, East Yard Communities for Environmental Justice; Theral Golden, West Long Beach resident, expressed support for staff's continued engagement with the affected communities through community workshops, as well as strong concerns over a potential MOU with the railroads. They supported zero-emission infrastructure requirements and the removal of banking provisions and requested any mitigation fee revenue to directly benefit the impacted communities. For additional details, please refer to the <a href="Webcast">Webcast</a> beginning at 1:04:47.

Marvin Pineda and Marcos Holguin, International Longshore and Warehouse Union, expressed concerns over potential job impacts of Proposed Rule 2304. They requested that staff engage labor organizations in developing the rule. For additional details, please refer to the <u>Webcast</u> beginning at 1:09:15.

Harvey Eder, Public Solar Coalition, commented on the history of railroads. For additional details, please refer to the <u>Webcast</u> beginning at 1:15:05.

#### **WRITTEN REPORTS (Items 2-4):**

# 2. Rule 2305 Implementation Status Report: Warehouse Actions and Investments to Reduce Emissions (WAIRE) Program

Chair Kracov noted that a detailed report will be provided on the WAIRE Program at the August committee meeting. For additional details, please refer to the Webcast beginning at 1:29:28.

# 3. Rule 2202 Activity Report: Rule 2202 Summary Status Report This item was received and filed.

# **4.** Lead Agency Projects and Environmental Documents Received This item was received and filed.

#### **OTHER MATTERS:**

#### 5. Other Business

There was no other business to report.

#### 6. Public Comment Period

There were two general public comments from Sarah Wiltfong and Mr. Eder. Sarah Wiltfong, Los Angeles County Business Federation (Bizfed) requested the timeline of when MATES VI data will be completed and available by staff. Chair Kracov indicated that staff has provided updates on MATES previously and asked staff to follow up directly with the commenter. Mr. Eder was concerned about equity and environmental justice issues.

#### 7. Next Meeting Date

The next regular Mobile Source Committee meeting is scheduled for Friday, May 19, 2023 at 9:00 a.m.

#### Adjournment

The meeting adjourned at 10:32 a.m.

#### **Attachments**

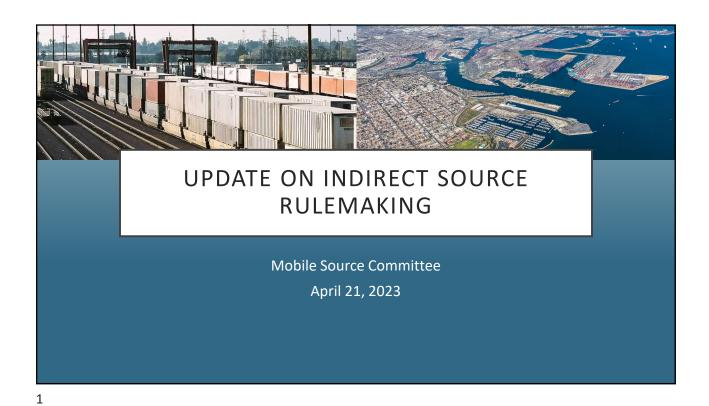
- 1. Attendance Record
- 2. Update on Indirect Source Rules Presentation
- 3. Rule 2305 Implementation Status Report
- 4. Rule 2202 Activity Report Written Report
- 5. Monthly Report on Environmental Justice Initiatives: CEQA Document Commenting Update Written Report

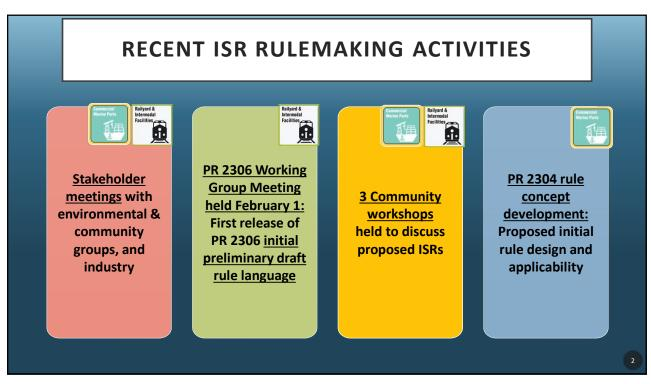
#### **ATTACHMENT 1**

#### SOUTH COAST AIR QUALITY MANAGEMENT DISTRICT MOBILE SOURCE COMMITTEE MEETING Attendance – April 21, 2023

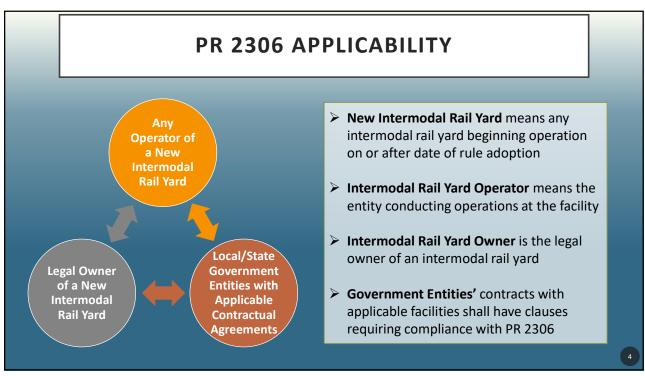
Board Member Gideon Kracov	South Coast AOMD Board Member
Mayor Larry McCallon	-
Supervisor Holly J. Mitchell	
Supervisor V. Manuel Perez	
Councilmember Nithya Raman	
Mayor Carlos Rodriguez	_
Mayor Carlos Rodriguez	South Coast AQMD Board Member
Guillermo Gonzales	Board Consultant (Perez)
Destiny Rodriguez	Board Consultant (Kracov)
Mark Taylor	Board Consultant (McCallon)
Mark Abramowitz	
Yasmine Agelidis	
Gabby Alvira	
Jan Victor Andasan	
Angie Balderas	
Chris Chavez	Coalition for Clean Air
Nemmi Cole	USC
Curtis Coleman	
Harvey Eder	Public Solar Power Coalition
Cecilia Garibay	
Fernando Gaytan	Earthjustice
Theral Golden	Westside Neighborhood Association
LB Gonzalezruiz	Public Member
Wendy Gutschow	Moving Forward Network
Dawny'all Heydari	Moving Forward Network
Marcus Holguin, Esq	SR. Holguin, PC
Lakshmi Jayaram	Ramboll
Thomas Jelenic	Pacific Merchant Shipping Association
John Jones	
Gillian Kass	Ramboll
Yassi Kavezade	Sierra Club
Heather Krycza	NRDC
Bill La Marr	California Small Business Alliance
Lisa Mirisola	Public Member
Uduak-Joe Ntuk	Long Beach City College
Peter Okurowski	CEA Consulting
Emily Pineda	<u> </u>
Marvin Pineda, Esq	
David Rothbart	
Patty Senecal	WSPA
Jen Simmons	
Jan Victor	
Sarah Wiltfong	
	•

T 1 A 11	
Jacob Allen	
Debra Ashby	-
Jason Aspell	•
Barbara Baird	
Rachel Ballon	_
Lawrence Brown	South Coast AQMD Staff
Phillip Crabbe, III	South Coast AQMD Staff
Scott Gallegos	South Coast AQMD Staff
Bayron Gilchrist	South Coast AQMD Staff
De Groenveld	South Coast AQMD Staff
Sheri Hanizavareh	South Coast AQMD Staff
Anissa Heard-Johnson	South Coast AQMD Staff
Mark Henninger	South Coast AQMD Staff
Aaron Katzenstein	
Michael Krause	South Coast AQMD Staff
Ian MacMillan	South Coast AQMD Staff
Terrence Mann	South Coast AQMD Staff
Ron Moskowitz	South Coast AQMD Staff
Susan Nakamura	South Coast AQMD Staff
Wayne Nastri	South Coast AQMD Staff
Sarah Rees	South Coast AQMD Staff
Mary Reichert	South Coast AQMD Staff
Aisha Reyes	South Coast AQMD Staff
Zafiro Sanchez	South Coast AQMD Staff
William Senga	South Coast AQMD Staff
Lisa Tanaka O'Malley	South Coast AQMD Staff
Anthony Tang	South Coast AQMD Staff
Elizabeth Vega	South Coast AQMD Staff
Mei Wang	South Coast AQMD Staff
Sam Wang	South Coast AQMD Staff
Vicki White	South Coast AQMD Staff
Paul Wright	South Coast AQMD Staff
Victor Yip	South Coast AQMD Staff





# UPDATE ON RAILYARD ISR — PR 2306





ISR COMMUNITY WORKSHOPS
KEY TAKEAWAYS

Desire major changes after years of

Key Takeaways from Community Feedback <u>Desire</u> major changes after years of pollution from local emission sources

<u>Support</u> a facility-wide emission limit approach

<u>Oppose</u> mechanisms which could delay emission reductions

**Expedite** deployment of zero emission technologies

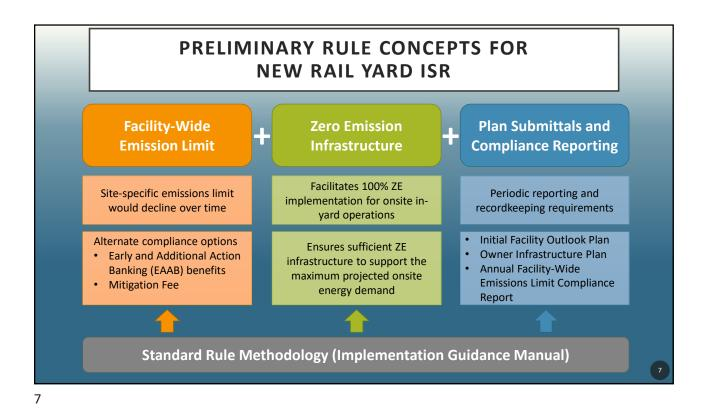
<u>Utilize</u> collected mitigation fee to directly benefit impacted communities

Requests outside of proposed rule:

- Workforce training, local hire, highroad jobs
- Vegetation barriers and air filters
- Increase interagency coordination to expedite electrification and infrastructure development
- Advocacy with land use agencies
- Transparency on air quality impacts of facilities

6

5



# PRELIMINARY CONCEPTS FOR ALTERNATE COMPLIANCE OPTIONS

Alternate compliance option for PR 2306 proposed in the form of Early and Additional Action Banking (EAAB)

#### Added emission reduction benefits:

Incentivize early and additional actions that will reduce emissions beyond rule requirements, such as:

- Early deployment of zero emission infrastructure
- Early and additional emission reductions beyond facility wide emission limit

#### Added compliance flexibility:

Quantified benefits from actions taken would assist towards facility wide emission limit compliance

- Eligibility to be decided by the type of action taken
- Limits will be placed on the value of earned benefits over time and lifespan

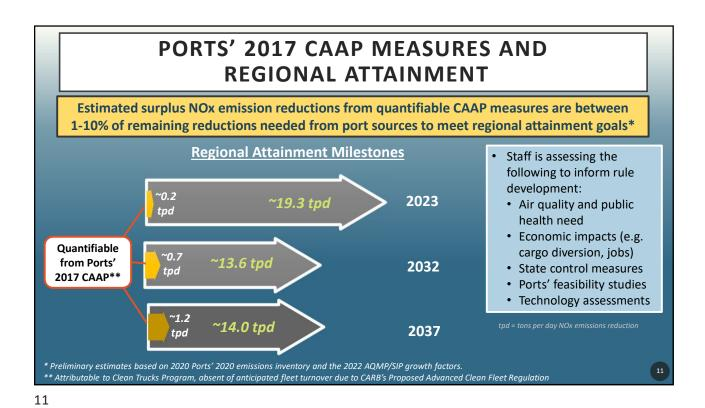
#### PR 2306 RULE CONCEPT UPDATES

- >Staff received additional feedback from community workshops on proposed rule concepts
  - Community pushback on compliance option involving banking mechanism
    - Concern of delayed emission reductions
  - Encouraged mitigation funding to be used for improvements in local communities, not as a way to "pay to pollute"
- Staff has not yet received feedback on rule concepts from industry since draft rule language released

Based on feedback received during rulemaking, staff is considering removal of the Early and Additional Action Banking mechanism from PR 2306

9

UPDATE ON PORTS ISR - PR 2304



PORTS' EMISSION REDUCTIONS DRIVEN BY STATE REGULATIONS Ports' CAAP Strategies Largely Assist San Pedro Bay Ports Emissions Total Emissions **Proposed and Recently Adopted** ling Equipment Reg – 2007-2017 **CARB Regulations/Measures:** CAAP VSR – 2008 CAAP Clean Truck Program – 2008-2012 Advancing the Clean Trucks Program to CARB Commercial Harbor Craft Reg – 2009-2020 CARB OGV Low-Sulfur Fuel Reg – 2009-2012 CARB Drayage Truck Reg – 2009-2013 CARB 1998 MOU with Railroads – 2010-2030 NOx (tons/day) phase out older trucks and transition to ZE trucks by 2035 60 CARB Truck and Bus Reg – 2012-2023 | CARB OGV At-Berth Reg – 2014-2020 Support and advance state-led efforts to transition terminal equipment to ZE by 2030 Further reduce emissions from ships atberth, and transitioning out the oldest, 2005 2006 2007 2008 2009 2010 2011 2012 2013 2014 2015 2016 2017 2018 2019 2020 2021 most polluting ships Expanding on-dock rail use to shift CARB regulations have served as backstops, driving more outbound cargo to go by rail Ports' emission reduction progress Ports ISR will be an additional driver for additional emission reduction at Ports

# MAXIMIZING ROLES OF PORT AUTHORITY AND TERMINAL OPERATOR IN PORT OPERATIONS

Staff is considering a port-wide emissions cap approach to both provide flexibility and push the port authority and terminal operators to fully utilize their unique tools to reduce port emissions and meet the emissions cap



#### **Port Authority's Tools**

- Facilitation of infrastructure installation
- Tariffs and Environmental Ordinances
- o Clean Truck Program
- o Demurrage / Container Dwell Fee
- CEQA mitigation measures
- Lease Agreements
  - May incorporate CAAP and other environmental measures
- Incentives
  - Vessel speed reduction
  - o Green ship incentives



#### Terminal Operator's Tools

- · Direct on-terminal actions
- o Clean Cargo Handling Equipment
- o On-terminal ZE infrastructure installation
- Alternative at-berth control facilitation
- Coordination with customers and sibling shipping lines to route cleaner ships
- Contractual agreements with customers
  - May incorporate applicable environmental regulations and CEQA mitigation measures

13

13

#### KEY UPCOMING PROPOSED CARB REGULATIONS

Proposed Advanced Clean Fleet Regulation

- Only ZEV can be added to drayage truck registry starting 2024
- Full turnover of rail yard and port drayage trucks to ZEV by 2035
- 100% emission reduction by 2035 and beyond for drayage trucks

Proposed In-Use Locomotive Regulation

- All new locomotives sold into California must be ZE starting 2030
- Establishes useful life of in-use locomotives to 23 years
- 31% emission reduction by 2037 in 2022 State SIP Strategy
- Implementation of state regulations aims to achieve a statewide target
  - No assurance of similar reductions at ports and railyards in South Coast Air Basin

ISRs for Ports and Rail Yards will not conflict with proposed regulations and may enhance their local implementation

14





### South Coast Air Quality Management District

21865 Copley Drive, Diamond Bar, CA 91765 (909) 396-2000, www.agmd.gov

#### **Rule 2305 Implementation Status Report:** Warehouse Actions and Investments to Reduce Emissions (WAIRE) Program

March 3, 2023 to March 31, 2023<sup>1</sup>

#### 1. Implementation and Outreach Activities:

Activity	Since Last Report	Since Rule Adoption
Calls and Emails to WAIRE Program Hotline (909-396-3140) and Helpdesk (waire-program@aqmd.gov)	165	3,654
Views of Compliance Training Videos (outside of webinars)	82	5,076
Emails Sent with Information About WAIRE Program Resources	6	~42,007
Visits to www.aqmd.gov/waire	1,722	~33,596
Presentations to Stakeholders	0	142

#### 2. Highlights of Recent Implementation Activities

Phase 1 warehouse operators (including those operators who conduct day-to-day operations in warehouses greater than or equal to 250,000 square feet) were required to submit their first Annual WAIRE Report (AWR) by March 2, 2023. As of March 31st, 492 warehouse operators submitted their AWRs. Of these, 60 warehouse operators still needed to submit the required fees (including mitigation fees, as applicable). As stated in the First Annual WAIRE Report, Phase 1 warehouse operators were anticipated to have a WAIRE Points Compliance Obligation of about 61,000 points. The 492 operators who submitted an AWR reported that they earned about 223,571 points.<sup>2</sup> Approximately \$8.9 million of these points were earned through mitigation fees, of which about \$6 million in mitigation fees were submitted by March 31, 2023. Staff will continue to reach out to warehouse operators to ensure they are fully complying with the rule and provide updates as data from the AWRs are analyzed and audited.

Staff continued to conduct targeted outreach to Phase 1 warehouse operators who have not yet submitted an Initial Site Information Report (ISIR) or Annual WAIRE Report (AWR) as well as responded to WAIRE Program emails and hotline calls. These efforts included conducting virtual consultation sessions to various stakeholders to broaden outreach efforts and provide technical support. Ongoing WAIRE Program implementation also included reviewing and verifying information in previously submitted reports, including the Warehouse Operations Notifications (WONs) and ISIRs.

<sup>&</sup>lt;sup>1</sup> Most monthly reports to Mobile Source Committee cover activities in the previous calendar month. This report excludes the first two days of March as the last report included data up to the compliance deadline for Phase 1 which ended March 2, 2023. 
<sup>2</sup> This information is subject to auditing and may vary after auditing has been completed.

Staff continued with in-person outreach efforts, focusing on the AB 617 designated community of South East Los Angeles (SELA). Staff conducted site visits to 9 warehouse buildings in the SELA community boundary to disseminate Rule 2305 program information, collect contact information for warehouse owners/operators, advise onsite personnel of Rule 2305 requirements, and provide technical assistance, as needed. Staff previously visited warehouses in the San Bernardino/Muscoy community and East Los Angeles and will continue to prioritize site visits in all AB 617 communities in the coming months.

#### **Anticipated Activities in April**

- Continue to conduct outreach to Phase 1 and Phase 2 warehouse operators to advise of Rule 2305 requirements, including tracking truck trips and earning WAIRE Points for the 2022 and 2023 compliance periods.
- Continue with in-person site visits to collect warehouse contact information, share information on rule requirements, and provide technical assistance, as needed.
- Continue to review and verify submitted information and analyze data submitted through R2305 reports (e.g., WONs, ISIRs, AWRs, early action AWRs).
- Continue to develop an approach for addressing business confidentiality concerns and making WAIRE Program data publicly accessible via the online F.I.N.D. tool on the South Coast AQMD website.
- Continue to enhance WAIRE POP to support improved functionality (e.g., program administration, and an amendment process for submitted reports).



# South Coast Air Quality Management District

21865 Copley Drive, Diamond Bar, CA 91765-4182 (909) 396-2000 • www.aqmd.gov

# **Rule 2202 Summary Status Report**

Activity for January 1, 2023 - March 31, 2023

<b>Employee Commute Reduction Progra</b>	am (ECRP)
# of Submittals:	99

<b>Emission Reduction Strategies (ERS)</b>		
# of Submittals:	32	

Air Quality Investment Program (AQIP) Exclusively				
County	# of Facilities	\$ Amount		
Los Angeles	2	\$	12,010	
Orange	0	\$	0	
Riverside	0	\$	0	
San Bernardino	0	\$	0	
TOTAL:	2	\$	12,010	

ECRP w/AQIP Combination	n		
<b>County</b>	# of Facilities	\$ A1	<u>nount</u>
Los Angeles	0	\$	0
Orange	0	\$	0
Riverside	0	\$	0
San Bernardino	0	\$	0
TOTAL:	0	\$	0

#### Total Active Sites as of March 31, 2023

EC	RP (AVR Surve	eys)	TOTAL				
ECRP <sup>1</sup>	AQIP <sup>2</sup>	ERS <sup>3</sup>	Submittals w/Surveys	AQIP	ERS	TOTAL	
522	8	71	601	102	647	1,350	
38.67%	0.59%	5.26%	44.52%	7.56%	47.92%	100%4	

#### Total Peak Window Employees as of March 31, 2023

EC	ECRP (AVR Surv		TOTAL			
ECRP <sup>1</sup>	AQIP <sup>2</sup>	ERS <sup>3</sup>	Submittals w/Surveys	AQIP	ERS	TOTAL
369,814	2,973	11,006	383,793	14,068	277,710	675,571
54.74%	0.44%	1.63%	56.81%	2.08%	41.11%	100%4

#### **Notes:**

- 1. ECRP Compliance Option.
- 2. ECRP Offset (combines ECRP w/AQIP). AQIP funds are used to supplement the ECRP AVR survey shortfall.
- 3. ERS with Employee Survey to get Trip Reduction credits. Emission/Trip Reduction Strategies are used to supplement the ECRP AVR survey shortfall.
- 4. Totals may vary slightly due to rounding.

BOARD MEETING DATE: May 5, 2023 AGENDA NO.

REPORT: Lead Agency Projects and Environmental Documents Received

SYNOPSIS: This report provides a listing of CEQA documents received by

South Coast AQMD between March 1, 2023 and March 31, 2023, and those projects for which South Coast AQMD is acting as lead

agency pursuant to CEQA.

COMMITTEE: Mobile Source, April 21, 2023, Reviewed

**RECOMMENDED ACTION:** 

Receive and file.

Wayne Nastri Executive Officer

SR:MK:MM:SW:ET

CEQA Document Receipt and Review Logs (Attachments A and B) – Each month, South Coast AQMD receives numerous CEQA documents from other public agencies on projects that could adversely affect air quality. A listing of all documents received during the reporting period March 1, 2023 to March 31, 2023 is included in Attachment A. A total of 53 CEQA documents were received during this reporting period and 14 comment letters were sent. A list of active projects for which South Coast AQMD staff is continuing to evaluate or prepare comments for January 2023 and February 2023 reporting period is included as Attachment B.

The Intergovernmental Review function, which consists of reviewing and commenting on the adequacy of the air quality analysis in CEQA documents prepared by other lead agencies, is consistent with the Board's 1997 Environmental Justice Guiding Principles and Environmental Justice Initiative #4. As required by the Environmental Justice Program Enhancements for FY 2002-03, approved by the Board in October 2002, each attachment notes proposed projects where South Coast AQMD has been contacted regarding potential air quality-related environmental justice concerns. South Coast

AQMD has established an internal central contact to receive information on projects with potential air quality-related environmental justice concerns. The public may contact South Coast AQMD about projects of concern by the following means: in writing via fax, email, or standard letters; through telephone communication; and as part of oral comments at South Coast AQMD meetings or other meetings where South Coast AQMD staff is present. The attachments also identify, for each project, the dates of the public comment period and the public hearing date, if applicable. Interested parties should rely on the lead agencies themselves for definitive information regarding public comment periods and hearings as these dates are occasionally modified by the lead agency.

In January 2006, the Board approved the Workplan for the Chairman's Clean Port Initiatives. One action item of the Chairman's Initiatives was to prepare a monthly report describing CEQA documents for projects related to goods movement and to make full use of the process to ensure the air quality impacts of such projects are thoroughly mitigated. In response to describing goods movement, CEQA documents (Attachments A and B) are organized to group projects of interest into the following categories: goods movement projects; schools; landfills and wastewater projects; airports; general land use projects, etc. In response to the mitigation component, guidance information on mitigation measures was compiled into a series of tables relative to off-road engines; on-road engines; harbor craft; ocean-going vessels; locomotives; fugitive dust; and greenhouse gases. These mitigation measure tables are on the CEQA webpages portion of South Coast AQMD's website at: <a href="http://www.aqmd.gov/home/regulations/ceqa/air-quality-analysis-handbook/mitigation-measures-and-control-efficiencies">http://www.aqmd.gov/home/regulations/ceqa/air-quality-analysis-handbook/mitigation-measures-and-control-efficiencies</a>. Staff will continue compiling tables of mitigation measures for other emission sources.

Staff focuses on reviewing and preparing comments for projects: where South Coast AQMD is a responsible agency; that may have significant adverse regional air quality impacts (e.g., special event centers, landfills, goods movement); that may have localized or toxic air quality impacts (e.g., warehouse and distribution centers); where environmental justice concerns have been raised; and which a lead or responsible agency has specifically requested South Coast AQMD review. If staff provided written comments to the lead agency as noted in the column "Comment Status," there is a link to the "South Coast AQMD Letter" under the Project Description. In addition, if staff testified at a hearing for the proposed project, a notation is provided under the "Comment Status." If there is no notation, then staff did not provide testimony at a hearing for the proposed project.

During the period of March 1, 2023 to March 31, 2023, South Coast AQMD received 53 CEQA documents which are listed in the Attachment A. In addition, there are 12 documents from earlier that either have been reviewed or are still under review. Those are listed in the Attachment B. The current status of the total 65 documents from Attachment A and B are summarized as follows:

- 14 comment letters were sent;
- 35 documents were reviewed, but no comments were made;
- 16 documents are currently under review.

(The above statistics are from March 1, 2023 to March 31, 2023 and may not include the most recent "Comment Status" updates in Attachments A and B.)

Copies of all comment letters sent to lead agencies can be found on South Coast AQMD's CEQA webpage at the following internet address: http://www.aqmd.gov/home/regulations/ceqa/commenting-agency.

South Coast AQMD Lead Agency Projects (Attachment C) – Pursuant to CEQA, South Coast AQMD periodically acts as lead agency for stationary source permit projects. Under CEQA, the lead agency is responsible for determining the type of CEQA document to be prepared if the proposal for action is considered to be a "project" as defined by CEQA. For example, an Environmental Impact Report (EIR) is prepared when South Coast AQMD, as lead agency, finds substantial evidence that the project may have significant adverse effects on the environment. Similarly, a Negative Declaration (ND) or Mitigated Negative Declaration (MND) may be prepared if South Coast AQMD determines that the project will not generate significant adverse environmental impacts, or the impacts can be mitigated to less than significance. The ND and MND are written statements describing the reasons why projects will not have a significant adverse effect on the environment and, therefore, do not require the preparation of an EIR.

Attachment C to this report summarizes the active projects for which South Coast AQMD is lead agency and is currently preparing or has prepared environmental documentation. As noted in Attachment C, South Coast AQMD continued working on the CEQA documents for two active projects during March 2023.

#### **Attachments**

- A. Incoming CEQA Documents Log
- B. Ongoing Active Projects for Which South Coast AQMD Has or Is Continuing to Conduct a CEQA Review
- C. Active South Coast AQMD Lead Agency Projects

#### **DRAFT**

# ATTACHMENT A\* INCOMING CEQA DOCUMENTS LOG March 1, 2023 to March 31, 2023

	<u>, , , , , , , , , , , , , , , , , , , </u>			
SOUTH COAST AQMD LOG-IN NUMBER PROJECT TITLE	PROJECT DESCRIPTION	TYPE OF DOC.	LEAD AGENCY	COMMENT STATUS
Warehouse & Distribution Centers  LAC230301-02 Gardena Industrial Center Project	Staff provided comments on the Mitigated Negative Declaration for the project, which can be accessed at: <a href="http://www.aqmd.gov/docs/default-source/ceqa/comment-letters/2022/november/LAC221018-08.pdf">http://www.aqmd.gov/docs/default-source/ceqa/comment-letters/2022/november/LAC221018-08.pdf</a> . The project consists of demolition of 296,630 square feet of existing structures, and construction of a 190,860 square foot warehouse on 8.46 acres. The project is located at 1600 West 135th Street near the southwest corner of West 135th Street and Alma Avenue.  Reference LAC221018-08	Response to Comments	City of Gardena	Document reviewed - No comments sent for this document received
Warehouse & Distribution Centers ORC230208-03	Comment Period: N/A  Public Hearing: N/A  The project consists of construction of a 35,000 square foot office building and a 20,000 square foot warehouse building for the development and use of an Emergency Operations Center. The	Notice of Preparation	Department of General Services	Document reviewed -
Southern Region Emergency Operations Center Project	project is located on southeast corner of North Shelly Circle and Doris Way in Costa Mesa.			No comments sent for this document received
Warehouse & Distribution Centers  ORC230309-01  Goodman Commerce Center Project	Comment Period: 3/1/2023 - 3/12/2023 Public Hearing: 3/13/2023  The project consists of construction of two warehouses totaling 390,268 square feet on 18.6 acres.  The project is located near the southwest corner of Corporate Avenue and Valley View Street.  Reference ORC230207-05	Response to Comments	City of Cypress	Document reviewed - No comments sent for this document received
	Comment Period: N/A Public Hearing: N/A			
Warehouse & Distribution Centers  RVC230301-04  Pre-Application Review No. 230008 (PAR230008)	The project consist of construction of three warehouse buildings totaling 656,718 square feet on 37.45 acres. The project is located on the southeast corner of Simpson Road and Patterson Avenue in Winchester.	Initial Project Consultation	Riverside County	Document reviewed - No comments sent for this document received
	Comment Period: 2/22/2023 - 3/8/2023 Public Hearing: 3/9/2023			

<sup>\*</sup>Sorted by Land Use Type (in order of land uses most commonly associated with air quality impacts), followed by County, then date received.

Documents received by the CEQA Intergovernmental Review program but not requiring review are not included in this report.

<sup># -</sup> Project has potential environmental justice concerns due to the nature and/or location of the project.

<sup>\*\*</sup> Disposition may change prior to Governing Board Meeting

SOUTH COAST AQMD LOG-IN NUMBER	PROJECT DESCRIPTION	TYPE OF	LEAD AGENCY	COMMENT
PROJECT TITLE		DOC.		STATUS
Warehouse & Distribution Centers  RVC230301-05  Plot Plan No. 220050, Change of Zone No. 2200062	The project consists of construction of a 1,925,301 square foot warehouse and 300,564 square feet of park uses on 51.1 acres. The project is located southeast corner of Cajalco Road and Decker Road in Riverside.	Initial Project Consultation	Riverside County	Document reviewed - No comments sent for this document received
	Comment Period: 2/17/2023 - 3/8/2023 Public Hearing: 3/9/2023			
Warehouse & Distribution Centers  RVC230308-02  McLaughlin and San Jacinto  Warehouses Project	The project consists of construction of five warehouses ranging between 88,498 square feet to 95,680 square feet on 31.44 acres. The project is located southeast corner of McLaughlin Road and Antelope Road.  http://www.aqmd.gov/docs/default-source/ceqa/comment-letters/2023/march-2023/RVC230308-02.pdf	Notice of Preparation	City of Menifee	South Coast AQMD staff commented on 3/29/2023
Warehouse & Distribution Centers	Comment Period: 3/1/2023 - 3/30/2023 Public Hearing: 3/13/2023 The project consists of construction of a 202,500 square foot warehouse on 10.02 acres. The	Notice of Intent	City of Perris	** Under
RVC230322-06 Development Plan Review 22-00015 (DPR 22-00015)	project is located on the southwest corner of East Nance Street and Redlands Avenue.  Reference RVC220614-05	to Adopt a Mitigated Negative Declaration	Only of Points	review, may submit written comments
	Comment Period: 3/17/2023 - 4/17/2023 Public Hearing: N/A			
Warehouse & Distribution Centers  RVC230329-04  Conditional Use Permit No. 22-05023	The project consists of construction of a 396,000 square foot warehouse on 19.16 acres. The project is located on the southwest corner of Mapes Road and Trumble Road.  Reference RVC220215-04	Notice of Intent to Adopt a Mitigated Negative Declaration	City of Perris	** Under review, may submit written comments
	Comment Period: 3/31/2023 - 5/1/2023 Public Hearing: N/A			

SOUTH COAST AQMD LOG-IN NUMBER	PROJECT DESCRIPTION	TYPE OF	LEAD AGENCY	COMMENT
PROJECT TITLE		DOC.		STATUS
Warehouse & Distribution Centers  SBC230301-06  Pepper Avenue Specific Plan Amendment and Industrial Development Project	The project consists of construction of a 485,000 square foot warehouse on 23.83 acres. The project is located near the northeast corner of Pepper Avenue and Walnut Avenue. Reference SBC220906-10 and SBC220308-03	Final Subsequent Environmental Impact Report	City of Rialto	Document reviewed - No comments sent for this document received
	Comment Period: N/A Public Hearing: 3/8/2023			
Warehouse & Distribution Centers  SBC230301-09  Hemlock Warehouse Development Project	The project consists of construction of a 882,000 square foot warehouse on 40.01 acres. The project is located on near the southeast corner of Hemlock Avenue and Santa Ana Avenue.	Notice of Preparation	City of Fontana	South Coast AQMD staff commented on 3/27/2023
Warehouse & Distribution Centers	http://www.aqmd.gov/docs/default-source/ceqa/comment-letters/2023/march-2023/SBC230301-09.pdf  Comment Period: 2/23/2023 - 3/27/2023 Public Hearing: 3/6/2023  The project consists of construction of a 181,100 square foot warehouse on 9.44 acres. The	Notice of Intent	City of Redlands	South Coast
SBC230308-05 LBA Redlands Warehouse Building	project consists of constitution of a 191,100 square foot watchouse on 3.44 acres. The project is located northeast corner of Iowa Street and Orange Blossom Trail.	to Adopt a Mitigated Negative Declaration	City of Rediands	AQMD staff commented on 3/29/2023
	http://www.aqmd.gov/docs/default-source/ceqa/comment-letters/2023/march-2023/SBC230308-05.pdf  Comment Period: 3/1/2023 - 3/30/2023 Public Hearing: N/A			
Warehouse & Distribution Centers	The project consists of construction of a 925,362 square foot warehouse on 57.28 acres. The	Final Negative	City of Chino	Document reviewed -
SBC230316-05 PL22-0028 (Vesting Tentative Parcel Map No. 20561), PL22-0029 (Site Approval) and PL22-0030 (Special Conditional Use Permit)	project is located on southeast corner of Remington Avenue and Flight Avenue.  Reference: SBC230215-03	Declaration		No comments sent for this document received
	Comment Period: 3/16/2023 - 3/20/2023 Public Hearing: 3/20/2023			

SOUTH COAST AQMD LOG-IN NUMBER	PROJECT DESCRIPTION	TYPE OF	LEAD AGENCY	COMMENT
PROJECT TITLE		DOC.		STATUS
Airports SBC230322-02 Ontario International Airport South Airport Cargo Center Project#	The project consists of construction of a 345,400 square foot building, a 104,300 square foot parking structure, and a 217,000 square foot truck yard facility with 43 trailer parking spaces. The project also includes modernization of a 2,600,000 square foot aircraft apron with 23 aircraft parking spaces on 97 acres. The project is located near the northwest corner of East Avion Street and Tower Drive in the City of Ontario.  Reference SBC211021-02	Notice of Availability of a Draft Environmental Impact Report	Ontario International Airport Authority	** Under review, may submit written comments
Industrial and Commercial	Comment Period: 3/13/2023 - 4/27/2023 Public Hearing: N/A  The project consists of replacement of timber wharf at the Phillips 66 marine oil terminal with	Notice of	Port of Los Angeles	** Under
LAC230301-01 Berths 148-151 (Phillips 66) Marine Oil Terminal and Wharf Improvement Project	concrete wharf in compliance with Marine Oil Terminal Engineering and Maintenance Standards (MOTEMS). The project is located at Berths 148-151 near the southeast corner of South Anacapa Street and South Fries Avenue in Wilmington within the designated AB 617 Wilmington, Carson, West Long Beach community.	Preparation Preparation		review, may submit written comments
	Comment Period: 2/23/2023 - 4/10/2023 Public Hearing: 3/14/2023			
Industrial and Commercial  LAC230308-04  Kaiser Permanente Baldwin Park Emergency Department Expansion and Medical Office Building Project	The project consists of expansion of a emergency department by 23,000 feet and construction of a 33,000 square foot medical building on 26.02 acres. The project is located on the northeast corner of Baldwin Park Boulevard and Bass Avenue.	Notice of Intent to Adopt a Mitigate Negative Declaration	City of Baldwin Park	Document reviewed - No comments sent for this document received
	Comment Period: 3/2/2023 - 4/1/2023 Public Hearing: 4/26/2023			
Industrial and Commercial  LAC230308-07  Development Plan Approval Case No. 999	The project consists of construction of a 99,847 square foot industrial building. The project is located near the southeast corner of Florence Avenue and Norwalk Boulevard.	Initial Project Consultation	City of Santa Fe Springs	Document reviewed - No comments sent for this document received
	Comment Period: 3/9/2023 - 3/12/2023 Public Hearing: 3/13/2023			

SOUTH COAST AQMD LOG-IN NUMBER	PROJECT DESCRIPTION	TYPE OF	LEAD AGENCY	COMMENT
PROJECT TITLE		DOC.		STATUS
Industrial and Commercial	The project consists of construction of a 122,644 square foot storage building on 13.61 acres. The	Site Plan	City of Beaumont	Document reviewed -
RVC230302-01 Beaumont Self- Storage PLAN2023- 0913	Opject is located near the northeast corner of Western Knolls Ave and Highway 60.  Comment Pariod: 2/6/2023 3/15/2023			No comments sent for this document received
	Comment Period: 2/6/2023 - 3/15/2023 Public Hearing: 3/2/2023			
Industrial and Commercial	The project consists of change of zone and construction of a 18,000 square foot truck sales and	Initial Project	City of Jurupa	Document
RVC230302-02 MA21276 - 9834 Mission Boulevard	repair facility. The project is located on southwest corner of Mission Boulevard and His Way.	Consultation	Valley	reviewed - No comments sent for this document received
	Comment Period: 3/2/2023 - 3/17/2023 Public Hearing: N/A			
Industrial and Commercial	The project consists of construction of an 89,000 square foot warehouse on 4.06 acres. The project is located near the southwest corner of Markham Street and Webster Avenue.	Notice of Intent to Adopt	City of Perris	** Under review, may
RVC230308-10 Parcel Merger 22-05296 and Development Plan Review 22-0002	Reference RVC220802-01	Mitigated Negative Declaration		submit written comments
	Comment Period: 3/10/2023 - 4/10/2023 Public Hearing: N/A			
Waste and Water-related	The project consists of amendments to the Hazardous Waste Generator Improvements Rule to	Other	Department of	Document reviewed -
ALL230329-07 Generator Improvements Rule	parallel the federal regulation changes made by the United States Environmental Protection Agency. The project has statewide applicability and includes six designated AB 617 communities:  1) East Los Angeles, Boyle Heights, West Commerce, 2) Eastern Coachella Valley, 3) San Bernardino, Muscoy, 4) Southeast Los Angeles, 5) South Los Angeles, and 6) Wilmington, Carson, West Long Beach.		Toxic Substances Control	No comments sent for this document received
	Comment Period: 3/24/2023 - 5/8/2023 Public Hearing: N/A			

\*\* Disposition may change prior to Governing Board Meeting

Documents received by the CEQA Intergovernmental Review program but not requiring review are not included in this report.

<sup># -</sup> Project has potential environmental justice concerns due to the nature and/or location of the project.

SOUTH COAST AQMD LOG-IN NUMBER	PROJECT DESCRIPTION	TYPE OF	LEAD AGENCY	COMMENT
PROJECT TITLE		DOC.		STATUS
Waste and Water-related  LAC230308-09 Rho-Chem LLC	The project consists of the hazardous waste facility's opposition to "unacceptable" compliance ties assignments for 2021 and 2022. The project is located at 425 Isis Avenue near the southwest corner of Isis Avenue and West Manchester Boulevard in Inglewood.  Reference LAC191002-01, LAC190716-05 and LAC130716-06  Comment Period: 3/9/2023 - 6/22/2023  Public Hearing: 6/22/2023	Permit  Modification	Department of Toxic Substances Control	** Under review, may submit written comments
Waste and Water-related	The project consists of demolishing an existing building for site redevelopment and abandonment	Initial Project	Los Angeles	** Under
LAC230316-04 Former Teledyn Cast Parts (Consolidated Foundries, Inc.) - 4200 West Valley Boulevard	of three onsite groundwater wells to conduct soil vaporing sampling for VOC impacts. The project is located near the northeast corner of Valley Boulevard and Faure Avenue in Pomona.	Consultation	Regional Water Quality Control Board	review, may submit written comments
	Comment Period: N/A  Public Hearing: N/A			
Waste and Water-related	The project consists of a renewal permit for the storage, treatment, and disposal of hazardous	Permit	Department of	** Under
LAC230322-04 Heraeus Precious Metals of North America, LLC.	wastes from a precious metal recycling facility. The project is located on the northeast corner of Alondra Boulevard and Carmenita Road in Santa Fe Springs.  Reference LAC191101-09	Modification	Toxic Substances Control	review, may submit written comments
	Comment Period: 3/22/2023 - 5/10/2023 Public Hearing: N/A			
Waste and Water-related	The project consists of an investigation extension of soil contaminated with lead, copper,	Other	Department of	** Under
LAC230322-08 Berg Metals Investigation	antimony, and zinc on 10.6 acres. The project is located at 2652 Long Beach Avenue near the southeast corner of Long Beach Avenue and East 24th Street in Los Angeles within the designated AB 617 South Los Angeles community.  Reference LAC210114-02		Toxic Substances Control	review, may submit written comments
	Comment Period: N/A Public Hearing: N/A			

SOUTH COAST AQMD LOG-IN NUMBER	PROJECT DESCRIPTION	TYPE OF	LEAD AGENCY	COMMENT
PROJECT TITLE		DOC.		STATUS
Waste and Water-related  LAC230329-01 SA Recycling Amendment to Permit No. 750 Project	The project consists of an amendment to an existing permit to allow ten years of continued operation for a scrap metal recycling facility. The project is located at Berths 210 and 211 on Terminal Island in Los Angeles within the designated AB 617 Wilmington, Carson, West Long Beach community.	Notice of Preparation	The City of Los Angeles Harbor Department	** Under review, may submit written comments
	Comment Period: 3/30/2023 - 4/28/2023 Public Hearing: 4/11/2023			
Waste and Water-related  LAC230329-02  SoCal Industrial Properties	The project consists of establishment of a land use covenant to restrict future land use on 1.7 acres. The project is located on the southeast corner of East 37th Street and Irving Street in Vernon.	Draft Removal Action Workplan	Department of Toxic Substances Control	Document reviewed - No comments sent for this document received
Waste and Water-related	Comment Period: 3/27/2023 - 4/26/2023 Public Hearing: N/A  The project consists of construction of 150 linear feet of sewer siphon ranging from 12 to 24	Notice of Intent	Las Virgenes	Document
LAC230329-08  Malibou Lake Siphon Replacement Project	inches in diameter. The project is located near the northwest corner of Lake Vista Drive and East Lake Shore Drive in Los Angeles.	to Adopt a Mitigated Negative Declaration	Municipal Water District and Triunfo Water & Sanitation District	reviewed - No comments sent for this document received
	Comment Period: 3/29/2023 - 4/28/2023 Public Hearing: N/A			
Waste and Water-related SBC230322-09 Pacific Gas & Electric Company, Topock Compressor Station	The project consists of updated progress in the reduction of hexavalent chromium and other contaminants in groundwater and soil for the Pacific Gas and Electric Company Topock Compressor Station and adjacent land. The project is located near the southwest corner of Interstate 40 and the Colorado River.  Reference LAC140627-01	Other	Department of Toxic Substances Control	** Under review, may submit written comments
	Comment Period: N/A Public Hearing: N/A			

SOUTH COAST AQMD LOG-IN NUMBER	PROJECT DESCRIPTION	TYPE OF	LEAD AGENCY	COMMENT
PROJECT TITLE		DOC.		STATUS
Wtilities  RVC230316-06  Conditional Use Permit No. PLN22-0020 and Plot Plan PLN22-0019 - "Bradley Road Monopine" Wireless  Communication Facility	t monopine and a 600 square foot wrought iron enclosure. The project is located on the athwest corner of Bradley Road and Holland Road.	Initial Project Consultation	City of Menifee	Document reviewed - No comments sent for this document received
	Comment Period: 3/16/2023 - 3/21/2023 Public Hearing: 3/22/2023			
Transportation	The project consists of reconstruction and widening of three roads, replacement of two bridges,	Notice of	County of Los	Document
LAC230308-01 The Old Road over Santa Clara River and the Southern Pacific Transportation Company (SPT Co.) Bridge, Et Al.	and reconfiguration of an intersection to accommodate for future traffic projections. The project is bounded by Newhall Ranch Road to the north, Interstate 5 to the east, Magic Mountain Parkway to the south, and Santa Clara River to the west.	Preparation	Angeles Department of Public Works	reviewed - No comments sent for this document received
	Comment Period: 3/6/2023 - 4/4/2023 Public Hearing: 3/16/2023			
Transportation	The project consists of construction of a 10 foot wide multi-use trail and sidewalk approximately	Notice of Intent	County of	Document reviewed -
RVC230329-09 Thermal/Oasis Active Transportation Project	14 miles. The project is bounded by 66th Avenue to the north, Pierce Street to the east, 74th Avenue to the south, and Harrison Street to the west in Thermal and Oasis within the designated AB 617 Eastern Coachella Valley community.	to Adopt a Mitigated Negative Declaration	Riverside Transportation Department	No comments sent for this document received
Transportation	Comment Period: 3/24/2023 - 4/24/2023 Public Hearing: 4/6/2023  The project consists of extending Pine Avenue eastward from State Route 71 to Euclid Avenue	Notice of Intent	City of Chino	Document
-	and widening the road into a four lane arterial. The project is bounded by El Prado Road to the	to Adopt a	City of Cililo	reviewed -
SBC230308-11 Pine Avenue Extension Project	north, Euclid Avenue to the east, El Prado Golf Courses to the south, and State Route 71 to the west.	Mitigated Negative Declaration		No comments sent for this document received
	Comment Period: 3/8/2023 - 4/6/2023 Public Hearing: N/A			

\*\* Disposition may change prior to Governing Board Meeting

Documents received by the CEQA Intergovernmental Review program but not requiring review are not included in this report.

<sup># -</sup> Project has potential environmental justice concerns due to the nature and/or location of the project.

SOUTH COAST AQMD LOG-IN NUMBER	PROJECT DESCRIPTION	TYPE OF	LEAD AGENCY	COMMENT
PROJECT TITLE		DOC.		STATUS
Institutional (schools, government, etc.)  LAC230322-03  McKinley Elementary School Campus  Master Plan Project	The project consists of demolition of existing structures and construction of two school buildings totaling 50,910 square feet, 55,000 square feet of parking lot uses, 14,500 square feet of playground uses and 3,500 square feet of lunch shelter uses on 6.48 acres. The project is located on the southeast corner of Arizona Avenue and 23rd Court in Santa Monica. Reference LAC230117-03	Notice of Availability of a Draft Environmental Impact Report	Santa Monica- Malibu Unified School District	Document reviewed - No comments sent for this document received
Institutional (schools, government, etc.)	Comment Period: 3/21/2023 - 5/4/2023 Public Hearing: 4/18/2023 The project consists of construction of a two school facility buildings totaling 27,600 square feet	Notice of Intent	La Canada Unified	Document
LAC230329-05 Paradise Canyon Elementary School Modernization Project	and renovations to existing facilities. The project is located at 471 Knight Way on northeast corner of Gould Avenue and Knight Way in La Canada.	to Adopt a Mitigated Negative Declaration	School District	reviewed - No comments sent for this document received
	Comment Period: 3/24/2023 - 4/25/2023 Public Hearing: 4/11/2023			
Institutional (schools, government, etc.)  ORC230301-03  Oak Creek Community Park Expansion and Improvements Park Design	The project consists of expansion, reconfiguration, and renovation of a 12 acre park on an 8 acres with new lighting systems, irrigation systems, parking spaces, and a dog park. The project is located near the northeast corner of Barranca Parkway and Valley Oak Drive.  Comment Period: 2/24/2023 - 3/27/2023  Public Hearing: N/A	Notice of Intent to Adopt a Mitigated Negative Declaration	City of Irvine	Document reviewed - No comments sent for this document received
Institutional (schools, government, etc.)	Comment Period: 2/24/2023 - 3/27/2023 Public Hearing: N/A  The project consists of construction of a community park on 10 acres. The project is located on	Notice of Intent	Desert Recreation	Document
RVC230301-07 Thermal Community Park	southeast corner of Olive Street and Church Street in Thermal within the designated AB 617 Eastern Coachella Valley community.	to Adopt a Mitigated Declaration	District	reviewed - No comments sent for this document received
	Comment Period: 2/21/2023 - 3/22/2023 Public Hearing: N/A			

SOUTH COAST AQMD LOG-IN NUMBER	PROJECT DESCRIPTION	TYPE OF	LEAD AGENCY	COMMENT
PROJECT TITLE		DOC.		STATUS
Institutional (schools, government, etc.)  RVC230329-06  Rancho Mirage High School Field  Lighting Project	the project consists of construction of 37 lighting poles ranging 50 to 100 feet in height. The roject is located at 31001 Rattler Road near the northeast corner of Ramon Road and Da Valrive in Rancho Mirage.	Notice of Preparation	Palm Springs Unified School District	Document reviewed - No comments sent for this document received
Retail  RVC230316-03  Plot Plan No. 210016	Comment Period: 3/27/2023 - 4/26/2023  The project consists of construction of a 3,516-square-foot convenience store, a gasoline service station with six pumps, and a 3,160-square-foot fueling canopy on 1.44 acres. The project is located near the southwest corner of Rosetta Canyon Drive and Central Avenue in the City of Lake Elsinore.  Reference RVC210415-01 and RVC201117-10	Notice of Intent to Adopt a Mitigated Negative Declaration	County of Riverside	Document reviewed - No comments sent for this document received
Retail RVC230322-05	Comment Period: 3/9/2023 - 4/7/2023 Public Hearing: 4/17/2023  The project consists of construction of three self storage facilities totaling 36,640 square feet and 15,170 square feet of landscaped uses. The project is located on the southeast corner of Holland Road and Haun Road.	Notice of Intent to Adopt a Negative	City of Menifee	Document reviewed - No
StaxUP Storage Expansion	Reference RVC220217-15  Comment Period: 3/17/2023 - 4/5/2023 Public Hearing: 4/12/2023	Declaration		comments sent for this document received
General Land Use (residential, etc.)  LAC230308-12  Golden Oaks Senior Living Housing Project	The project consists of construction of 25 residential units for senior citizens on .47 acres. The project is located on near the northeast corner of Norwalk Boulevard and Rincon Drive.	Notice of Intent to Adopt a Mitigated Negative Declaration	City of Whittier	Document reviewed - No comments sent for this document received
	Comment Period: 3/3/2023 - 4/3/2023 Public Hearing: 4/25/2023			

\*\* Disposition may change prior to Governing Board Meeting

Documents received by the CEQA Intergovernmental Review program but not requiring review are not included in this report.

<sup># -</sup> Project has potential environmental justice concerns due to the nature and/or location of the project.

SOUTH COAST AQMD LOG-IN NUMBER	PROJECT DESCRIPTION	TYPE OF	LEAD AGENCY	COMMENT
PROJECT TITLE		DOC.		STATUS
General Land Use (residential, etc.)  LAC230316-01  8426 North Kester Avenue	The project consists of demolition of an existing residential unit and construction of nine residential units on .76 acres. The project is located near the southeast corner of Kester Avenue and Chase Street.	Notice of Intent to Adopt a Mitigated Negative Declaration	City of Los Angeles	Document reviewed - No comments sent for this document received
General Land Use (residential, etc.)  LAC230329-03  Artesia Place Project (Artesia Boulevard Corridor Specific Plan Amendment)	Comment Period: 3/9/2023 - 3/29/2023 Public Hearing: N/A  The project consists of construction of 80 residential units, 8,650 square feet of commercial uses, and 40,265 square feet of open space on 3.3 acres. The project is located at 11709 Artesia Boulevard on the northeast corner of Artesia Boulevard and Alburtis Avenue.  Reference ORC220816-01	Draft Environmental Impact Report	City of Artesia	Document reviewed - No comments sent for this document received
	Comment Period: 3/27/2023 - 5/10/2023 Public Hearing: N/A			
General Land Use (residential, etc.)  LAC230329-10  Future Street Single-Family  Development	The project consists of construction of two residential units on .28 acres and the development of eight parcels for future housing development. The project is located near the southeast corner of Future Street and Kilbourn Street.	Initial Study	City of Los Angeles	Document reviewed - No comments sent for this document received
	Comment Period: 3/23/2023 - 4/12/2023 Public Hearing: N/A			
General Land Use (residential, etc.)  RVC230302-03 8th St Apts CORE PP2023-0557	The project consists of construction of 48 residential units on 1.26 acres. The project is located on southeast corner of 8th Street and Illinois Avenue.	Site Plan	City of Beaumont	Document reviewed - No comments sent for this document received
	Comment Period: 3/2/2023 - 3/15/2023 Public Hearing: 3/16/2023			

\*\* Disposition may change prior to Governing Board Meeting

Documents received by the CEQA Intergovernmental Review program but not requiring review are not included in this report.

<sup># -</sup> Project has potential environmental justice concerns due to the nature and/or location of the project.

SOUTH COAST AQMD LOG-IN NUMBER	PROJECT DESCRIPTION	TYPE OF	LEAD AGENCY	COMMENT
PROJECT TITLE		DOC.		STATUS
General Land Use (residential, etc.)  RVC230308-06  General Plan Amendment (PEN20-	The project consists of construction of 108 residential units 32.56 acres. The project is located near the northeast corner of Morton Road and Jennings Court.	Notice of Intent to Adopt a Mitigate Negative Declaration	City of Moreno Valley	Document reviewed - No comments
0095), Change of Zone (PEN20-0096), Conditional Use Permit for a Planned Unit Development (PEN21-0066), and Tentative Tract Map No. 38459 (PEN22-0127)	Comment Period: 2/2/2022 2/21/2022 Public W N/A	Declaration		sent for this document received
	Comment Period: 3/2/2023 - 3/31/2023 Public Hearing: N/A			
General Land Use (residential, etc.)	The project consists of construction of 185 residential units on 40.62 acres. The project is located	Notice of Intent	City of Perris	Document
RVC230308-08 Planned Development Overlay 21- 05038, Tentative Tract Map 21-05037 (TTM-37904), and Development Plan Review 21-00002	on the northeast corner of Mountain Avenue and McPherson Road.	to Adopt Mitigated Negative Declaration		reviewed - No comments sent for this document received
	Comment Period: 2/23/2023 - 3/27/2023 Public Hearing: N/A			
General Land Use (residential, etc.)	The project consists of construction of 240 residential units on 17.20 acres. The project is located	Notice of Intent	City of Menifee	Document reviewed -
RVC230322-07 Village at Junipero Multi-family Project	on the northeast corner of McCall Boulevard and Junipero Road.  Reference RVC220301-04	to Adopt a Mitigate Negative Declaration		No comments sent for this document received
	Comment Period: 3/17/2023 - 4/5/2023 Public Hearing: 4/12/2023			
General Land Use (residential, etc.)	The project consists of construction of 7,194 residential units, 925,000 square feet of commercial uses, and 2,767,148 square feet of industrial uses on 584 acres. The project is located on the	Notice of	City of Ontario	** Under review, may
SBC230301-08 Rich-Haven Specific Plan (PSPA22-001)#	uses, and 2,767,148 square feet of industrial uses on 584 acres. The project is located on the southwest corner of Interstate 15 and State Route 60.  Reference SBC221018-15	Availability of a Draft Environmental Impact Report		submit written comments
	Comment Period: 2/24/2023 - 4/10/2023 Public Hearing: N/A			

SOUTH COAST AQMD LOG-IN NUMBER	PROJECT DESCRIPTION	TYPE OF	LEAD AGENCY	COMMENT
PROJECT TITLE		DOC.		STATUS
Plans and Regulations  ALL230308-13  Zero-Emission Forklift Rulemaking	e project consist of transition of forklift fleets from spark-ignited forklifts to zero-emission hnology to achieve the emission-reduction goals in the 2016 State Strategy for the State plementation Plan, 2016 Mobile Source Strategy, 2020 Mobile Source Strategy, and stainable Freight Action Plan, and Governor's Executive Order N-79-20. The project has tewide applicability and includes six designated AB 617 communities: 1) East Los Angeles, yle Heights, West Commerce, 2) Eastern Coachella Valley, 3) San Bernardino, Muscoy, 4) utheast Los Angeles, 5) South Los Angeles, and 6) Wilmington, Carson, West Long Beach.	Notice of Preparation	California Air Resources Board	Document reviewed - No comments sent for this document received
Plans and Regulations	Comment Period: 3/7/2023 - 4/6/2023 Public Hearing: N/A  The project consists of the rehabilitation and adaptive resuse of the Saks Fifth Avenue Women's	Notice of	City of Beverly	** Under
LAC230316-02 9600 Wilshire Boulevard Specific Plan	Building, the retention of an existing commercial building, and the construction of future residential, retail, office, and other related uses in the Specific Plan Area. The project is located on the southeast corner of Wilshire Boulevard and South Bedford Avenue.	Preparation	Hills	review, may submit written comments
	Comment Period: 3/9/2023 - 4/10/2023 Public Hearing: 3/29/2023			
Plans and Regulations  LAC230322-11  Community Development Block Grant - Disaster Recovery (CDBG-DR)	The project consist of establishment of the Owner-Occupied Housing Mitigation (OOM) Program to provide funding for housing needs in areas impacted by the 2020 disasters and to apply wildfire mitigation features in homes. OOM is being evaluated programmatically under a tiered National Environmental Policy Act (NEPA) Environmental Assessment because of the use of federal funds. The project encompasses 4,083 square miles and is bounded by Ventura County to the north, counties of Riverside and San Bernardino to the east, Orange County to the south, and the Pacific Ocean to the west. The project includes four designated AB 617 communities: 1) East Los Angeles, Boyle Heights, West Commerce, 2) South Los Angeles, 3) Southeast Los Angeles, and 4) Wilmington, Carson, West Long Beach. Reference LAC221101-01	Other	California Department of Housing and Community Development	** Under review, may submit written comments
	Comment Period: 3/22/2023 - 4/20/2023 Public Hearing: N/A			
Plans and Regulations  ORC230322-01  Bristol Specific Plan Project	The project consists of demolition of an existing shopping center and construction of 3,750 residential units, a hotel with 250 rooms, a senior living facility with 200 units, 350,000 square feet of commercial uses, and 570,636 square feet of park uses on 41.1 acres. The project is located on the southwest corner of West MacArthur Boulevard and South Bristol Street.	Notice of Preparation	City of Santa Ana	** Under review, may submit written comments
	Comment Period: 3/17/2023 - 4/16/2023 Public Hearing: 3/30/2023			

SOUTH COAST AQMD LOG-IN NUMBER	PROJECT DESCRIPTION		TYPE OF DOC.	LEAD AGENCY	COMMENT STATUS
PROJECT TITLE		. 1		C'A CM 'C	
Plans and Regulations  RVC230322-10  Planning Application: DEV2023-003, Major Plot Plan No. PLN23-0031, Tentative Tract Map No. PLN23-0027 (TR38651)	The project consists of subdividing 8.20 acres into 36 residential lots ranging approximat 7,200 square feet per lot. The project is located at the northeast corner of Menifee Road a Road.		Site Plan	City of Menifee	Document reviewed - No comments sent for this document received
	Comment Period: 3/16/2023 - 4/4/2023 Public Hearing: 4/4	1/2023			

# ATTACHMENT B\* ONGOING ACTIVE PROJECTS FOR WHICH SOUTH COAST AQMD HAS OR IS CONTINUING TO CONDUCT A CEQA REVIEW

SOUTH COAST AQMD LOG-IN NUMBER	PROJECT DESCRIPTION	TYPE OF	LEAD AGENCY	COMMENT
PROJECT TITLE		DOC.		STATUS
Waste and Water-related LAC230214-04	The project consists of construction of surface water and groundwater drainage systems and structural reinforcement to control landslide on 206 acres. The project is bounded by Buma Road	Draft Environmental	City of Rancho Palos Verdes	**Under review, may
Portuguese Bend Landslide Mitigation Project	to the north and east, the Pacific Ocean to the south, and Peppertree Drive to the west.  Reference LAC201117-07	Impact Report		submit written comments
	Comment Period: 2/9/2023 - 4/14/2023 Public Hearing: 3/21/2023			
Warehouse & Distribution Centers	The project consists of construction of three warehouses totaling 954,796 square feet, 28,000	Notice of	City of Irwindale	South Coast
LAC230214-03 Irwindale Gateway Specific Plan	square feet of office uses, and 253,736 square feet of landscaping uses on 68.1 acres. The project is located bounded by Live Oak Lane to the north and east, Live Oak Avenue to the south, and Interstate 605 to the west.	Preparation		AQMD staff commented on 3/17/2023
	http://www.aqmd.gov/docs/default-source/ceqa/comment-letters/2023/march-2023/LAC230214-03.pdf			
	Comment Period: 2/10/2023 - 3/18/2023 Public Hearing: 3/3/2023			
Warehouse & Distribution Centers  LAC230214-05  East End Studios ADLA	The project consists of demolition of two warehouses totaling 622,000 square feet and construction of a 674,175 square foot production studio campus on 14.6 acres. The project is located on the southeast corner of Alameda Street and 6th Street.	Notice of Preparation	City of Los Angeles	South Coast AQMD staff commented on 3/10/2023
	http://www.aqmd.gov/docs/default-source/ceqa/comment-letters/2023/march-2023/LAC230214-05.pdf			
	Comment Period: 2/9/2023 - 3/10/2023 Public Hearing: 2/23/2023			
Warehouse & Distribution Centers	The project consists of construction of seven warehouse buildings totaling 637,718 square feet on	Notice of	County of Riverside	South Coast AQMD staff
RVC230201-02 Temescal Valley Commerce Center	46.13 acres. The project is located on the southeast corner of Temescal Canyon Road and Dawson Canyon Road in the community of Temescal Valley.  Reference RVC211119-04	Preparation		commented on 3/1/2023
	http://www.aqmd.gov/docs/default-source/ceqa/comment-letters/2023/march-2023/RVC230201-02.pdf			
	Comment Period: 1/23/2023 - 3/1/2023 Public Hearing: 2/6/2023			
Warehouse & Distribution Centers	The project consists of construction of two warehouses totaling 411,829 square feet. The project	Site Plan	City of Menifee	South Coast AOMD staff
RVC230221-12 Plan PLN23-0040 Menifee Logistics Warehouses	is located southeast corner of Ethanac Road and Evans Road.			commented on 3/15/2023
	http://www.aqmd.gov/docs/default-source/ceqa/comment-letters/2023/march-2023/RVC230221-12.pdf			
	Comment Period: 2/21/2023 - 3/15/2023 Public Hearing: N/A			

<sup>\*</sup>Sorted by Comment Status, followed by Land Use, then County, then date received.

<sup># -</sup> Project has potential environmental justice concerns due to the nature and/or location of the project.

<sup>\*\*</sup> Disposition may change prior to Governing Board Meeting

#### ATTACHMENT B ONGOING ACTIVE PROJECTS FOR WHICH SOUTH COAST AQMD HAS OR IS CONTINUING TO CONDUCT A CEQA REVIEW

SOUTH COAST AQMD LOG-IN NUMBER	PROJECT DESCRIPTION	TYPE OF	LEAD AGENCY	COMMENT
PROJECT TITLE		DOC.		STATUS
Industrial and Commercial  RVC230111-04  West Campus Upper Plateau Project	The project consists of demolition of 14 military bunkers, and construction of 65.32 acres of business park uses, 143.31 acres of industrial uses, 42.22 acres of commercial and retail uses, 37.91 acres of public streets, 60.28 acres of recreational uses, 17.72 acres of open space, 2.84 acres of public facilities, and 445.43 acres of conservation uses on 817.90 acres. The project is located on the southwest corner of Meridian Parkway and Alessandro Boulevard in Riverside. Reference RVC211123-02	Notice of Availability of a Draft Environmental Impact Report	March Joint Powers Authority	South Coast AQMD staff commented on 3/9/2023
	http://www.aqmd.gov/docs/default-source/ceqa/comment-letters/2023/march-2023/RVC230111-04.pdf  Comment Period: 1/9/2023 - 3/10/2023 Public Hearing: N/A			
Waste and Water-related  LAC230207-11  North County Solid Waste Collection Services Project	The project consists of implementing contracts with solid wastes haulers to establish either residential and commercial franchises or garbage disposal districts in Acton, Agua Dulce, Antelope Valley, and Quartz Hill. The project is bounded by Kern County to the north, San Bernardino County to the east, Angeles National Forest to the south, and Ventura County to the west.  http://www.aqmd.gov/docs/default-source/ceqa/comment-letters/2023/march-2023/LAC230207-11.pdf	Notice of Preparation	County of Los Angeles Department of Public Works	South Coast AQMD staff commented on 3/1/2023
	Comment Period: 2/2/2023 - 3/3/2023 Public Hearing: 2/16/2023			
Waste and Water-related ORC230207-03 Boysen Park	The project consists of development of cleanup actions to remove 1200 cubic yards of soil contaminated with arsenic, copper, lead, and mercury on 24.6 acres. The project is located at southwest corner of Vermont Avenue and South State College Boulevard in Anaheim. <a href="http://www.aqmd.gov/docs/default-source/ceqa/comment-letters/2023/march-2023/ORC230207-03.pdf">http://www.aqmd.gov/docs/default-source/ceqa/comment-letters/2023/march-2023/ORC230207-03.pdf</a>	Draft Removal Action Workplan	Department of Toxic Substances Control	South Coast AQMD staff commented on 3/13/2023
	Comment Period: 2/9/2023 - 3/13/2023 Public Hearing: N/A			
RVC230214-10 Beaumont Village	The project consists of construction of seven commercial buildings totaling 42,897 square feet, 15,066 square feet of restaurant uses, a 3,130 square foot convenience store, a 3,605 square foot car wash facility, a gasoline service station with 12 pumps, and a 3,096 square foot fueling canopy on 12.39 acres. The project is located on the northwest corner of Oak Valley and Beaumont Avenue.  Reference RVC220607-02, RVC190809-08, RVC190809-07, and RVC190809-06 <a href="http://www.aqmd.gov/docs/default-source/ceqa/comment-letters/2023/march-2023/RVC230214-10.pdf">http://www.aqmd.gov/docs/default-source/ceqa/comment-letters/2023/march-2023/RVC230214-10.pdf</a> Comment Period: 2/14/2023 - 3/1/2023  Public Hearing: 3/2/2023	Site Plan	City of Beaumont	South Coast AQMD staff commented on 3/1/2023
General Land Use (residential, etc.)	The project consists of construction of 51 residential units, a 25,340 square foot medical office	Notice of	City of Seal Beach	South Coast
ORC230131-03 Old Ranch Country Club Specific Plan Project	facility, a 109,015 square foot hotel with 150 rooms, a 2,650 maintenance facility, and a 3-level parking structure. The project is located near the northwest corner of Lampson Avenue and Basswood Street.	Preparation		AQMD staff commented on 3/7/2023
	http://www.aqmd.gov/docs/default-source/ceqa/comment-letters/2023/march-2023/ORC230131-03.pdf  Comment Period: 2/6/2023 - 3/7/2023 Public Hearing: 2/22/2023			

<sup># -</sup> Project has potential environmental justice concerns due to the nature and/or location of the project.
\*\* Disposition may change prior to Governing Board Meeting

#### ATTACHMENT B ONGOING ACTIVE PROJECTS FOR WHICH SOUTH COAST AQMD HAS OR IS CONTINUING TO CONDUCT A CEQA REVIEW

SOUTH COAST AQMD LOG-IN NUMBER PROJECT TITLE	PROJECT DESCRIPTION	TYPE OF DOC.	LEAD AGENCY	COMMENT STATUS
General Land Use (residential, etc.)  RVC230216-02  Beyond Menifee - Plot Plan No. PLN 23-0028	The project consists of construction of 240 residential units, 71,100 square feet of retail and medical uses, 13,809 square feet of restaurant uses, a 7,460 square foot convenient store, a 1,790 square foot car wash facility, and a 5,980 square foot fueling station on 17.3 acres. The project is located on the northwest corner of McCall Boulevard and Aspel Road.		City of Menifee	South Coast AQMD staff commented on 3/10/2023
	http://www.aqmd.gov/docs/default-source/ceqa/comment-letters/2023/march-2023/RVC230216-02.pdf  Comment Period: 2/16/2023 - 3/10/2023 Public Hearing: N/A			
Plans and Regulations  SBC230214-07  Euclid Mixed Use Specific Plan Project - PSP22-001	The project consists of construction of 466 residential units, 290,131 square feet of commercial uses, and 1,386,776 square feet of business park uses on 84.1 acres. The project is bounded by Schaefer Avenue to the north, Sultana Avenue to the east, Edison Avenue to the south, and Euclid Avenue to the west.	Notice of Preparation	City of Ontario	South Coast AQMD staff commented on 3/10/2023
	http://www.aqmd.gov/docs/default-source/ceqa/comment-letters/2023/march-2023/SBC230214-07.pdf  Comment Period: 2/10/2023 - 3/13/2023 Public Hearing: 2/22/2023			

<sup># -</sup> Project has potential environmental justice concerns due to the nature and/or location of the project.
\*\* Disposition may change prior to Governing Board Meeting

# ATTACHMENT C ACTIVE SOUTH COAST AQMD LEAD AGENCY PROJECTS THROUGH MARCH 31, 2023

PROJECT DESCRIPTION	PROPONENT	TYPE OF	STATUS	CONSULTANT
Quemetco is proposing to modify existing South Coast AQMD permits to allow the facility to recycle more batteries and to eliminate the existing daily idle time of the furnaces. The proposed project will increase the rotary feed drying furnace feed rate limit from 600 to 750 tons per day and increase the amount of total coke material allowed to be processed. In addition, the project will allow the use of petroleum coke in lieu of or in addition to calcined coke, and remove one existing emergency diesel-fueled internal combustion engine (ICE) and install two new emergency natural gas-fueled ICEs.		DOCUMENT Environmental Impact Report (EIR)	The Draft EIR was released for a 124-day public review and comment period from October 14, 2021 to February 15, 2022 and approximately 200 comment letters were received.  Staff held two community meetings, on November 10, 2021 and February 9, 2022, which presented an overview of the proposed project, the CEQA process, detailed analysis of the potentially significant environmental topic areas, and the existing regulatory safeguards. Written comments submitted relative to the Draft EIR and oral comments made at the community meetings, along with responses will be included in the Final EIR which is currently being prepared by the consultant.	
Sunshine Canyon Landfill is proposing to modify its South Coast AQMD permits for its active landfill gas collection and control system to accommodate the increased collection of landfill gas. The proposed project will: 1) install two new low emission flares with two additional 300-horsepower electric blowers; and 2) increase the landfill gas flow limit of the existing flares.		Subsequent Environmental Impact Report (SEIR)	South Coast AQMD staff reviewed and provided comments on the preliminary air quality analysis, health risk assessment (HRA), and Preliminary Draft SEIR which are currently being addressed by the consultant.	J