QUARTERLY 2023 CSC MEETING #3

EAST LOS ANGELES, BOYLE HEIGHTS, WEST COMMERCE

JULY 13, 2023



Bernard Tolliver
Senior Public Affairs Specialist

AGENDA



- CSC Member Updates & Announcements
- CERP Updates:
 - Boyle Heights Community Plan Update
 California Air Resources Board
 - How to File a Complaint
 - Truck Idling Enforcement
- CAMP Update



ELA, BH, WC, CSC 2023

Member Updates



AB 617 Statewide Survey

English AB 617 Survey Link:

https://tinyurl.com/2sx9u54b

The deadline to complete the survey is July 21st.



Please contact project director, Dr. Jonathan London (jklondon@ucdavis.edu) and Peter Nguyen (pvtnguyen@ucdavis.edu) with any questions or concerns.

AB 617 Encuesta Estatal

Enlace encuesta en español:

https://tinyurl.com/y9bz7cyb

Complete la encuesta antes del 21 de julio.



Comuníquese con el director del proyecto, el Dr. Jonathan London (jklondon@ucdavis.edu) y Peter Nguyen (pvtnguyen@ucdavis.edu) si tiene alguna pregunta o inquietud.







- In 2023, South Coast AQMD launched a new employee volunteer program, Working with Communities, in partnership with Habitat for Humanity International.
- This program brings together community partners, agency personnel and local stakeholders to improve quality of life through improvements and/or building of housing, greenspace, and other projects.
- The program is part of South Coast AQMD's commitment to improve local and regional air quality and make a difference in AB 617 and environmental justice communities throughout our four-county jurisdiction.














Playhouses provide a space for imagination

Connect with other children and encourages outdoor activity with air quality themes



Inspires curiosity

Crostin



Playhouse Dimensions & Guidelines

South Coast AQMD will deliver the playhouse to the selected community location.

- Playhouse dimensions are approximately 5'x4'x5
- Area needed, approximately 42 square feet
- Approximate weight of playhouse 75 pounds

7/13/2023 Playhouse Presentation

- Email recommended organization(s) to clopez@aqmd.gov.
 - Include the name of the recommended location and contact information of suggested day care, school, or organization
 - Include the address or cross streets of recommended location
- For more information contact Cristina Lopez at (909) 396-2114.

COMMUNITY LIAISON

EAST LOS ANGELES, BOYLE HEIGHTS, WEST COMMERCE

http://www.aqmd.gov/ab617/elabhwc

Bernard Tolliver

Sr. Public Affairs Specialist btolliver@aqmd.gov

(909) 396-2029

General AB 617 inquiries:

ab617@aqmd.gov

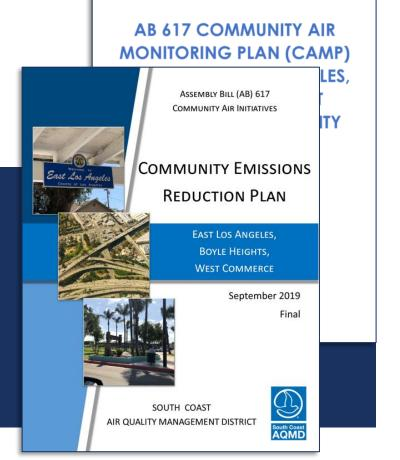


CERP IMPLEMENTATION UPDATE

3RD QUARTER 2023

East Los Angeles, Boyle Heights, West Commerce July 13, 2023

Nish Krishnamurthy, Ph.D. Acting Program Supervisor



2023 ELABHWC CSC MEETING TIMELINE







GENERAL INDUSTRIAL FACILITIES / LAND-USE




GENERAL INDUSTRIAL FACILITIES OVERVIEW

- Chapter 5h General Industrial, Action 3*
 - ☐ Goal: Reduce air pollution impacts from facilities
 - Action: Consult with land use agencies to develop guidelines that could reduce air pollution impacts
- Objective: Provide update on the status of the Boyle Heights Community Plan



SOUTH COAST AQMD BOYLE HEIGHTS COMMUNITY PLAN COMMENT HIGHLIGHTS

- South Coast AQMD submitted comment letter on April 18
 - Limit impacts from warehouses including requirements for:
 - I,000-foot buffers between warehouses and sensitive receptors
 - Truck entrances/exits not to traverse past residences
 - "No truck idling" signage
 - Restricting truck parking in residential areas
 - 1,000-foot buffer between chrome platers and residences
 - Air quality complaint signage at industrial facilities
 - Pavement repair requirements at solid waste facilities





Boyle Heights Community Plan Update

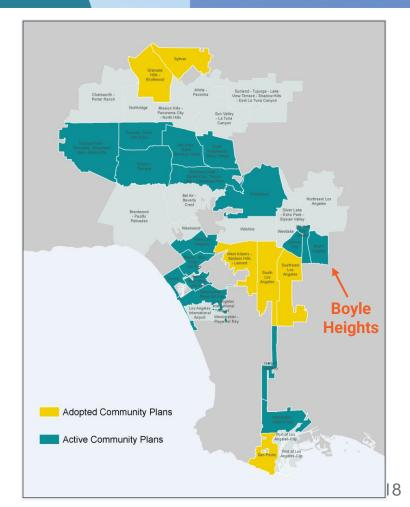
LOS ANGELES CITY PLANNING

Summer 2023

What is a Community Plan?

Each city in California is required to address land use in its General Plan. In Los Angeles, land use is addressed through the City's **35 Community Plans**.

The Community Plans function as a **guide for growth and adaptation** in neighborhoods, providing specific policies and strategies **to achieve each community's vision** and the broader objectives of the General Plan.



Components of the Plan Update

Policy Document

GOALS AND POLICIES

MC GOAL 1

Promote the establishment of Mobility Hubs at major transit stations and intersections in Boyle Heights to and to enhance first mile/last mile connections.

primary multimodal north-south corridor and promote major east-west corridors.

Ensure that major destinations within the community are safe pedestrian crossings, and wayfinding signage.

MC 1.4

and intersections by pursuing opportunities to provide that follow desired pedestrian routes.

MC15

Improve the travel experience for bus riders by ensuring

Encourage the development of dedicated bus lanes on Soto Street and Whittier Boulevard in order to improve transit reliability and efficiency.

MC 1.8

Prioritize locations on the High Injury Network, as designated by LADOT, for safety improvements in order to achieve high-impact reductions in injuries and fatalities.

Maximize pedestrian and bicycle safety around schools.

Employ traffic calming measures along Collector Streets passing through neighborhoods to discourage vehicle traffic from traveling at unsafe speeds in predominantly

MC GOAL 2

major intersections and along corridors by implementing improvements such as:

leading pedestrian intervals scramble crosswalks

-right turn limitations for vehicles at red lights


-pedestrian crossing facilities at midblock locations

pedestrian volumes, as feasible.

Land Use Map



Zoning



Why is this Plan being updated now?

- The Boyle Heights Community Plan was last updated in 1998
- This plan update process began in 2012
- City Planning has been conducting outreach and engagement for the past several years with residents, stakeholders, and community organizations



Key Past Outreach Events











What We've Heard from the Boyle Heights Community

Environmental Justice Rent Stabilized Housing

Street Vending
Flexible Spaces Mixed

Clean Jobs
Neighborhood Identity

Affordable Housing Local Tienditas Use Walkable Amenities Safeguard Households Healthy Foods Mobility Options For Everyone



Community Centers & Mixed-Use Corridors



Direct growth to transit nodes and key corridors

Housing & Complete Neighborhoods



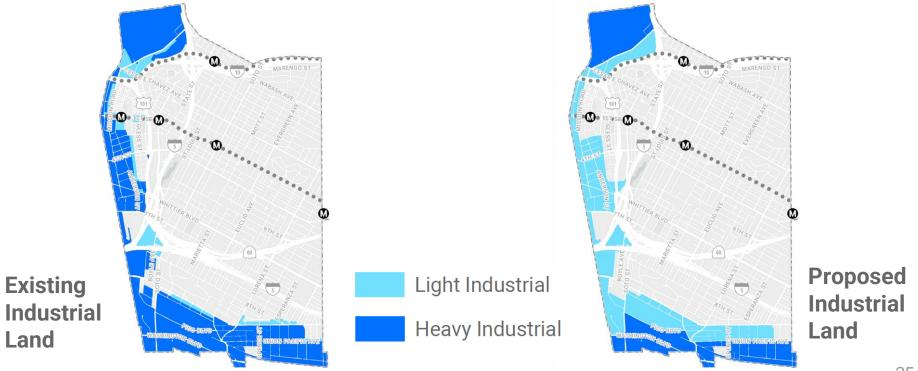
Accommodate new housing units while safeguarding existing households

Jobs & Economic Development



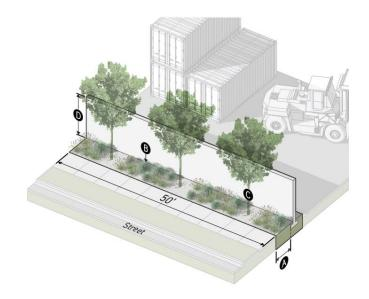
Preserve land for local jobs and address incompatibility between industrial uses and sensitive uses

Maintain Industrial Land for Jobs

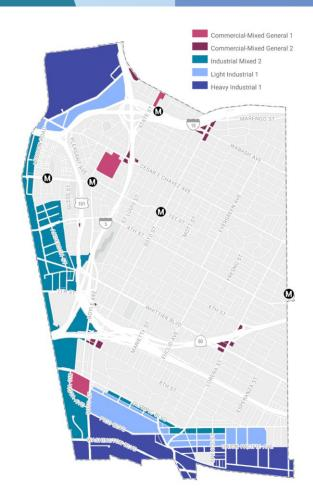


CUGU Regulations are Embedded into New Zoning Regulations



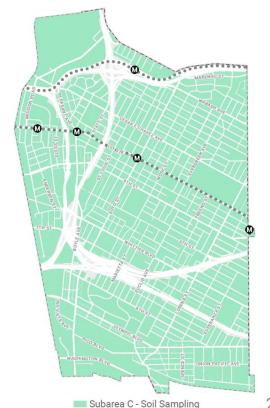


Limit new auto-related uses from locating near residential uses



CPIO Subarea C: Soil Sampling

Subarea C ensures that soil contaminants are identified and mitigated prior to ground disturbance



Recent Milestones

July 2022: Draft Environmental Impact Report Released; Updated draft Policy Document, Land Use Map, Zoning, and CPIO Released

October 2022: Public Hearing

December 2022: Cultural Heritage Commission

April 2023: City Planning Commission Hearing and recommended approval

Next Steps

- Final Environmental Impact Report
- City Council Planning and Land Use Management (PLUM)
 Committee
- Full City Council for Adoption



Plan Process Timeline

Continued Opportunities for Input

WE ARE HERE



2006-2016 Listen

2006-2009: Conduct background research, data collection, and gather initial input

2012: Relaunch public outreach

2016: CEOA: Release Notice of Preparation and hold Environmental Scoping Meeting



2017-2019 Share

Draft the plan vision, goals and policies, and identify initial zoning concepts

Share proposed Draft Policy Document

Host workshops and info sessions



2020 Consult

Release Draft Affordable Housing Strategy, Draft Zoning, and updated Draft Policy Document



2021-2022 Refine

Publish Draft EIR (DEIR)

DEIR public comment period

Respond to comments on the DEIR and prepare Final EIR



2022-2023 Adopt


Hold Open House and Public Hearing

Adoption process starts with a City Planning Commission Hearing, followed by PLUM/City Council Public Hearings

PUBLIC ENGAGEMENT OPPORTUNITIES

To inform the draft plan and zoning, outreach has been conducted for the past several years through workshops, open houses, and community meetings. For a full summary of past outreach, please visit planning4LA org/bhplan.





TRUCK IDLING ENFORCEMENT UPDATE



NEIGHBORHOOD AND FREEWAY TRAFFIC FROM TRUCKS OVERVIEW

- Chapter 5b Neighborhood and Freeway Traffic from Trucks, Action 1*
 - Goal: Reduce truck idling
 - Action: Conduct quarterly truck idling sweeps
- Objective: Provide a truck idling enforcement update

^{*} http://www.agmd.gov/docs/default-source/ab-617-ab-134/steering-committees/east-la/cerp/carb-submittal/final-cerp.pdf?sfvrsn=8#page=126

- File complaints by:
 - Calling I-800-CUT-SMOG®
 - Online at https://xappp.aqmd.gov/complaints/NewComplaint.aspx
 - Via the South Coast AQMD Mobile App
- 24 hours a day, 7 days a week
- Complaints regarding odors, dust, truck idling, etc.
- Complainant information confidential
- Complaints can be made anonymously
- STAFF RESPONDS TO ALL COMPLAINTS!



Download South Coast AQMD's Mobile App!



Android



iOS

SOUTH COAST AQMD COMPLAINT RESPONSE PROGRAM





Truck Idling Sweep Update

CARB Enforcement Division
July 13, 2023

Truck Idling Regulation

Diesel-fueled trucks and buses can idle for up to 5 minutes, and for longer if they are Clean Idle certified.



Trucks cannot idle for more than 5 minutes. within 100 feet of restricted areas:









Schools



Situations when idling is allowed:

- When stuck in traffic
- When queuing in line
- In emergency situations (e.g., adverse weather conditions or mechanical failures
- During a truck inspection or servicing



CARB Idling Enforcement in 2022

Inspection Type	Inspection Count	Violations	Compliance Rate
Commercial	1537	32	97.9%
School	9	0	100%

Inspections conducted across 76 days throughout the year.

Blue icons indicate starting points for CARB inspectors, who inspected trucks and buses at multiple locations throughout the community.

Idling complaints:

Contact SCAQMD: 1-800-CUT SMOG (1-800-288-7664),

or submit a complaint to CalEPA:

https://calepa.ca.gov/enforcement/complaints/



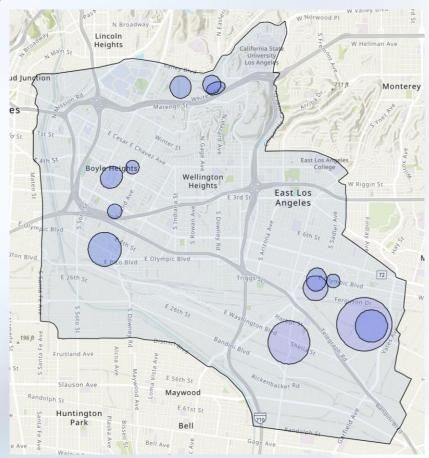
https://webmaps.arb.ca.gov/edvs/




South Coast AQMD Idling Enforcement in 2022

Quarter 1 – Quarter 4 Idling Sweeps

- 158 idling inspections, 0 violations observed
- Inspections conducted near Theodore Roosevelt High School, First Street Elementary School, Sunrise Elementary School, JSL Foods International and various locations in East Los Angeles, Commerce and south Montebello







CAMP IMPLEMENTATION UPDATE

MOHAMMAD SOWLAT, Ph.D.

Air Quality Specialist

msowlat@aqmd.gov



CERP COMMITMENTS METAL PROCESSING FACILITIES

Chapter 5d, Action I

- Identify sources of high toxic metal emissions
- If elevated levels of toxic metals persist, perform follow up actions



Determine if enforcement actions are needed

Target Pollutants

Particles or dust, especially dust containing metals, such as:

- lead, arsenic, chromium, copper, nickel
- these metals are classified as toxic air contaminants (TAC), or air toxics



SOURCES OF AMBIENT METALS IN PARTICULATE MATTER





CAMP STRATEGY METAL-PROCESSING FACILITIES







*Under Development

Fixed-Site Monitoring Objectives

- Provide real-time data in the community
- Track progress
- Support CERP

Mobile Monitoring Surveys

Objectives

- Identify areas with persistent elevated levels
- Assess community impact
- Support CERP

Follow-up Monitoring (Source Characterization)

Objective

- Characterize emissions& exposure near facilities
- Support CERP





Fixed-Si¹ Monitori

Objectiv

- Provide real-tire in the communit

This metal monitor measures concentrations of several metals, including air toxics such as arsenic, lead, nickel, etc.





*Under Development

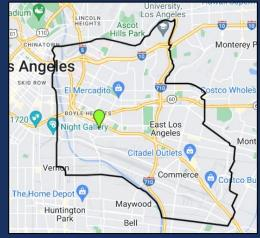
Follow-up
Monitoring
(Source
Characterization)

Objective





FIXED-SITE MONITORING AT RESURRECTION CHURCH SITE

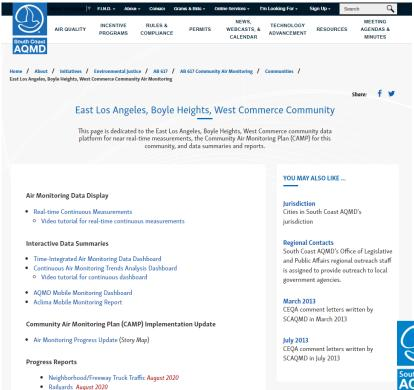




WHERE TO ACCESS UPDATES AND MONITORING DATA

ELABHWC monitoring webpage provides access to real-time air quality data, CAMP documents, and air monitoring progress reports:

http://www.aqmd.gov/ab617/monitoring/elabhwc



REAL-TIME CONTINUOUS MEASUREMENTS

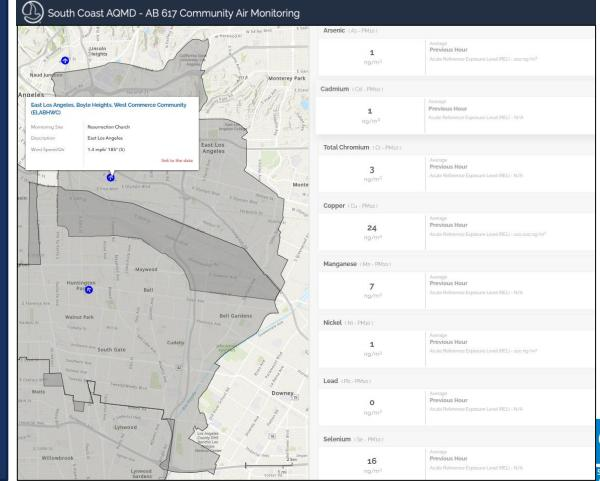
- Provides real-time data access
- Tutorial video has been posted on AB 617 webpage
- Use the link or the QR code below to access the data display tool and tutorial:

http://www.aqmd.gov/ab617/monitoring/elabhw

<u>c</u>



If you have questions and/or comments, please contact:
Payam Pakbin ppakbin@aqmd.gov





CONTINUOUS TRENDS ANALYSIS DASHBOARD

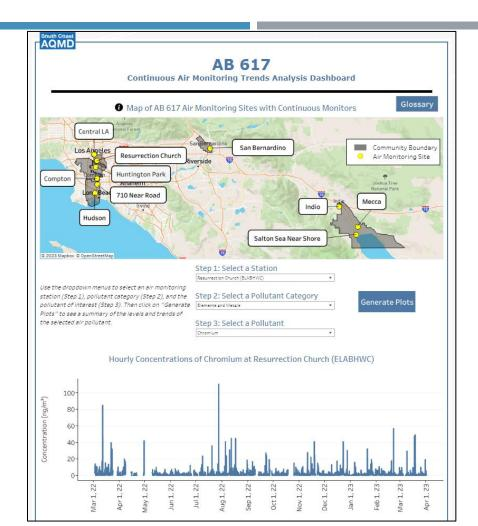
- Allows users to analyze and summarize trends in the continuous data
- Tutorial video has been posted on AB 617 webpage
- Click the link or QR code below to access the dashboard and tutorial:

http://www.aqmd.gov/ab617/monitoring/elabhw

<u>c</u>



If you have questions and/or comments, please contact:
Payam Pakbin ppakbin@aqmd.gov





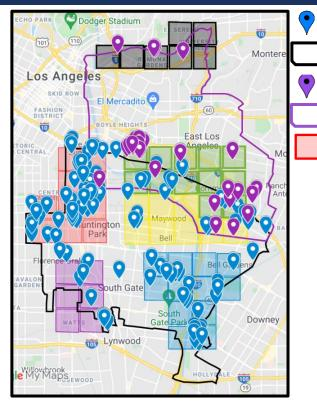
MOBILE MONITORING MEASUREMENTS OF AIR TOXIC METALS

Monitoring Approach:

- Targeted measurements within the identified clusters of metal processing facilities
- Conduct mobile measurements in each cluster for several days

Prioritization Criteria:

- Location of metals emission sources
 - Metal processing facilities
 - Freeways and major roadways
- Proximity of these sources to residential areas











Identified Clusters



MOBILE MONITORING MEASUREMENTS OF AIR TOXIC METALS

Summary of Efforts:

 Mobile monitoring surveys performed: 49 (since June 2022)

Next Steps:

- Analysis and interpretation of data
- Follow-up actions in areas with persistent elevated levels of metals
- Assessing how the monitoring data can be used for further actions that can potentially lead to emission reductions





DISCUSSION

Comments, Questions, Concerns?

Mohammad Sowlat msowlat@aqmd.gov 909-396-3144

Payam Pakbin ppakbin@aqmd.gov
909-396-2122





JOIN THE CLEAN AIR TEAM! ¡ÚNETE AL EQUIPO DE AIRE LIMPIO!



APPLY ONLINE APLICA EN LINEA



4 Day Work Week

Semana de trabajo

de 4 días



Retirement Plan Plan de retiro



Telework up to 3 Days/Week

Teletrabajo hasta 3

dias/semana



Life Insurance Benefits Beneficios del seguro de vida



Medical, Dental and Vision Insurance Seguro médico, dental y de la vista



Wellness Programs Programas de bienestar



13 Paid Holidays

13 días festivos pagados



Continued Education Reimbursement Reembolso de educación continua

Public Comments