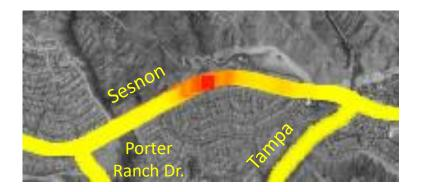

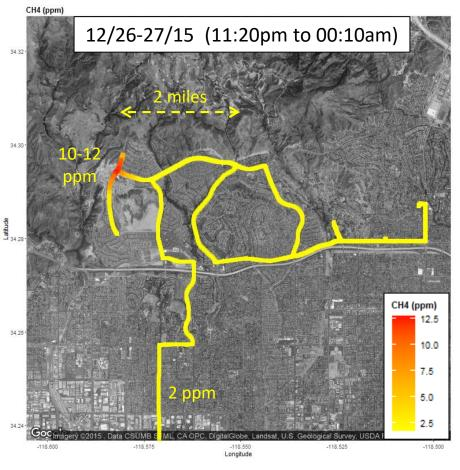


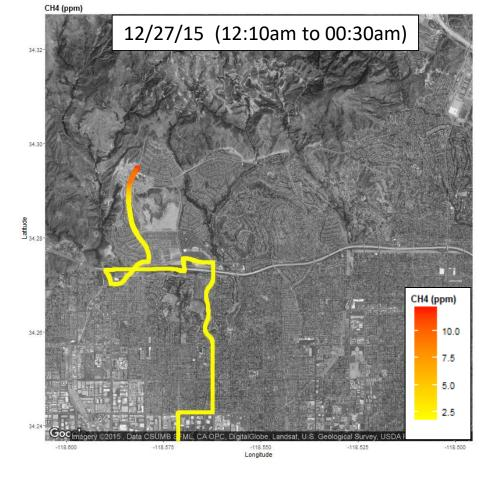
- Northerly winds
- The highest methane concentrations (up to 55 ppm) were measured on Sesnon Blvd, between Porter Ranch Dr. and Tampa Ave. and not too far from (and downwind of) the SoCalGas facility
- A distinctive smell of mercaptan was detected on Sesnon Blvd
- The methane concentration decreased gradually driving from Porter Ranch towards the 118 freeway and reached 2 ppm (background) ~4 miles south of Sesnon Blvd

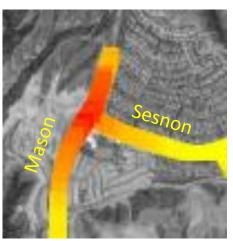




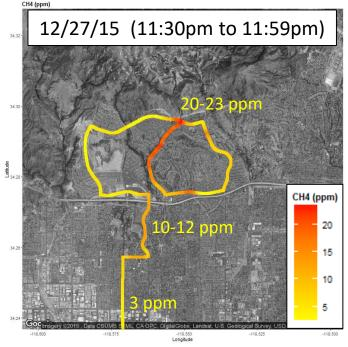
 The highest methane concentrations were slightly above background

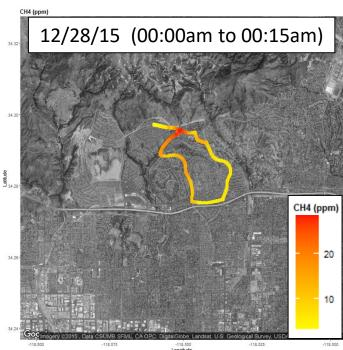


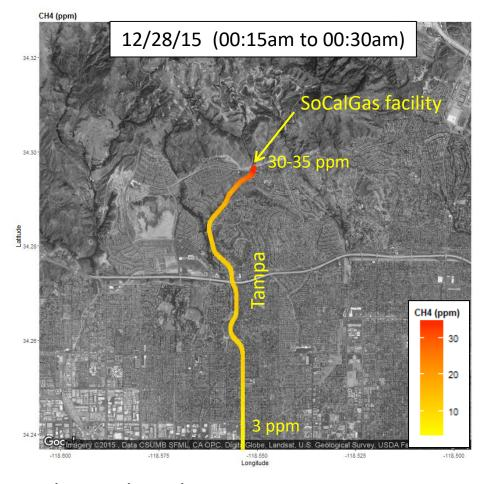




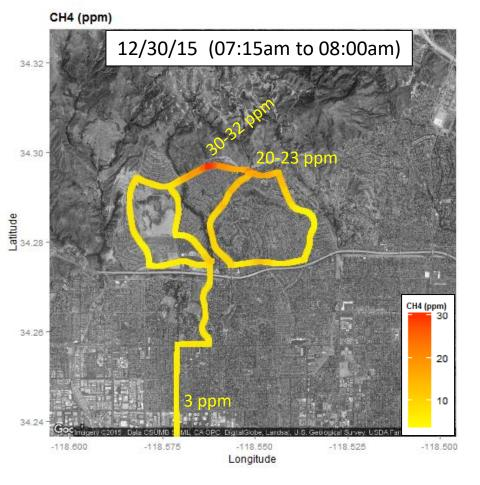
- Easterly winds
- The highest methane concentrations (10-12 ppm) were measured at the intersection between Sesnon Blvd and Mason, about 2 miles West of the source
- No smell of mercaptan was detected

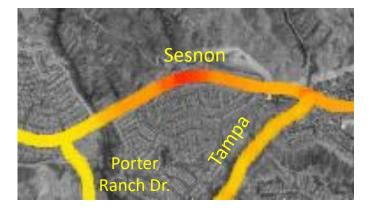




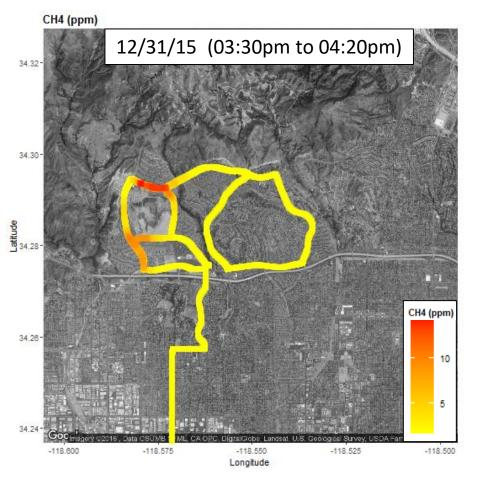



- Calm wind conditions
- Elevated baseline levels (> 3ppm)
- The highest methane concentrations (30-35 ppm) were measured at the entrance of the SoCalGas facility (between Sesnon and Tampa) and decreased gradually moving south on Tampa
- No smell of mercaptan was detected



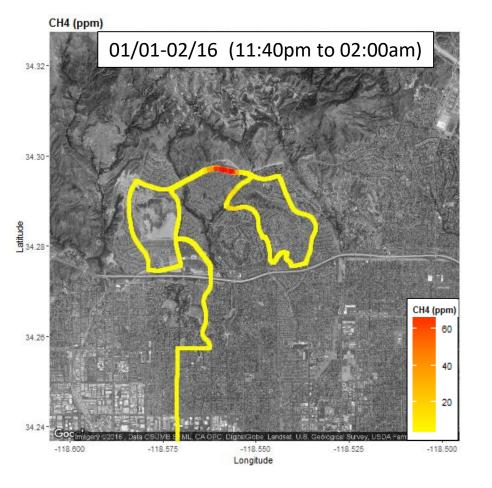


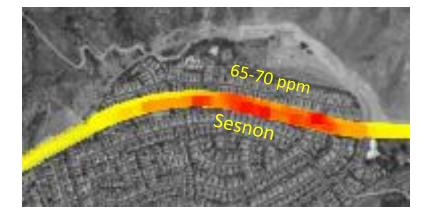
- Calm wind conditions
- Slightly elevated baseline methane levels (~3ppm)
- The highest methane concentrations (30-32 ppm) were measured on Sesnon Blvd near High Glen Way, where one of South Coast AQMD monitoring trailer is located
- No smell of mercaptan was detected



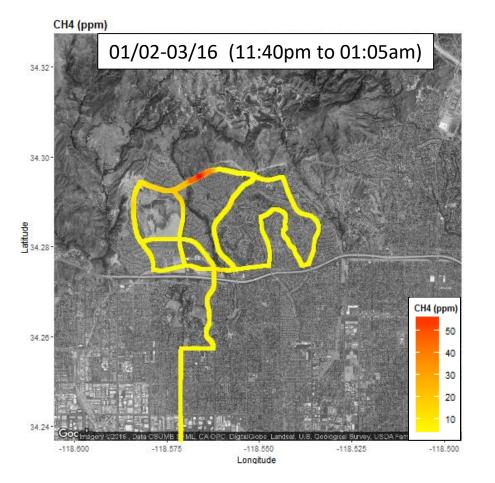



- Winds were blowing from North-East
- The highest methane concentrations (12-14 ppm) were measured on Sesnon Blvd near
  Porter Ranch Community School, where one of South Coast AQMD monitoring trailer is located
- Increased concentrations were also measured on Mason St. (south of Corbin)
- No smell of mercaptan was detected



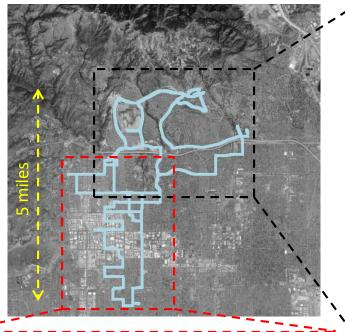


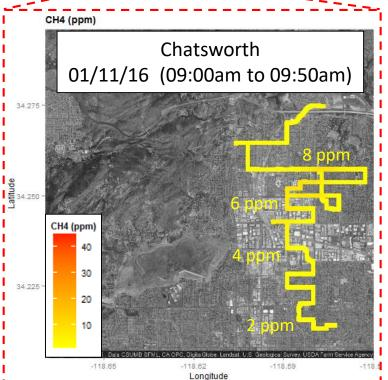
- Winds were calm and blowing from the North
- The highest methane concentrations (65-70 ppm) were measured on Sesnon Blvd
- The smell of mercaptan was very pronounced

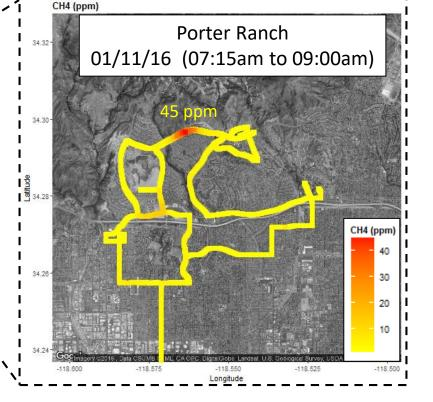




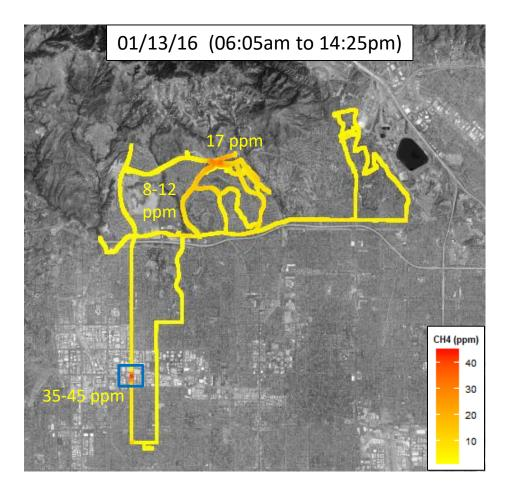
- Winds were calm and blowing from the North
- The highest methane concentrations (55-60 ppm) were measured between Sesnon Blvd and Crystal Springs
- Increased methane levels were also measured on Porter Ranch Dr. (near Senson)
- The smell of mercaptan was very pronounced



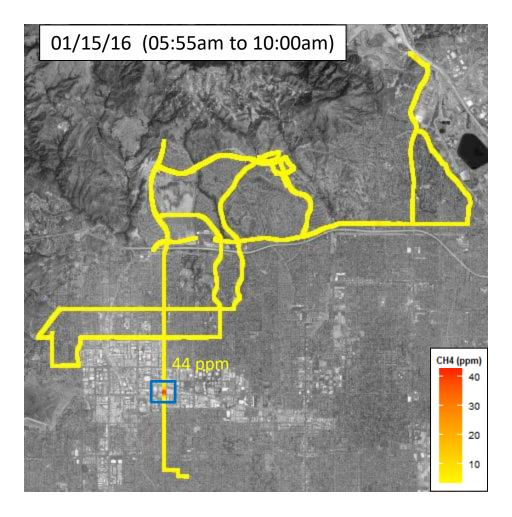




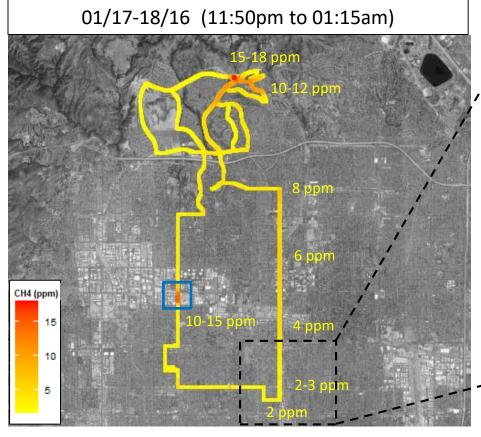
- Winds were blowing from North-East
- The highest methane concentrations (up to 45 ppm) were measured on Sesnon Blvd; here the smell of mercaptan was quite pronounced
- Methane concentrations decreased gradually moving South-West towards Chatsworth and returned to background level (2ppm) about 5 miles South of the SoCalGas facility
- Methane levels in Chatsworth were 2 to 4 times higher than background



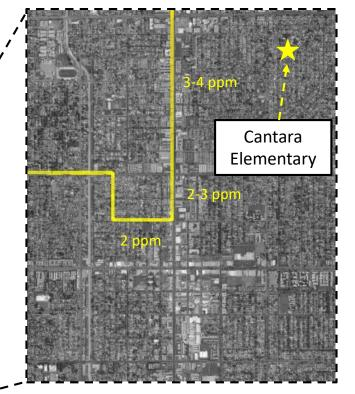
- Overcast / calm winds
- The highest methane concentrations (35-45 ppm) were measured in Winnetka near Mason Ave. and Nordhoff St. These elevated methane levels are probably not related to natural gas emissions from Aliso Canyon
- Increased methane concentrations (up to 17 ppm) were also measured on Sesnon Blvd; here no smell of mercaptan was detected



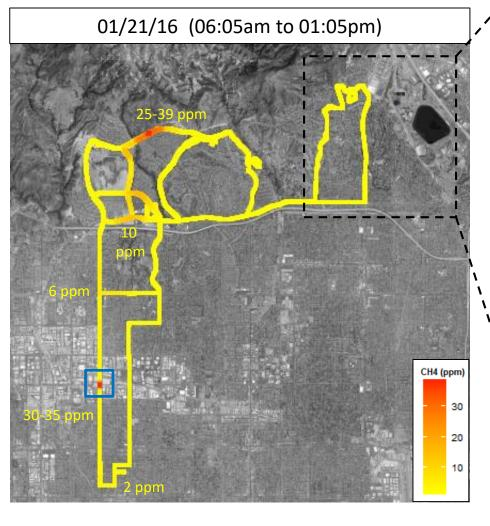
- Overcast / low clouds / calm winds
- The highest methane concentrations (44 ppm) were measured in Winnetka near Mason Ave. and Nordhoff St. These elevated methane levels are probably not related to natural gas emissions from Aliso Canyon

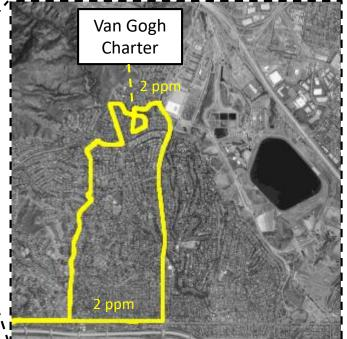


- Winds were blowing from North / North-West
- The highest methane levels (15-18 ppm) were measured on Sesnon Blvd; here no smell of mercaptan was detected
- Methane concentrations decreased gradually moving towards Northridge and returned to background level (2ppm) about 6.5 miles South of the SoCalGas facility
- Increased methane levels (10-15 ppm) were also measured in Winnetka near Winnetka Ave. and Nordhoff St. These elevated concentrations are probably not related to natural gas emissions from Aliso Canyon

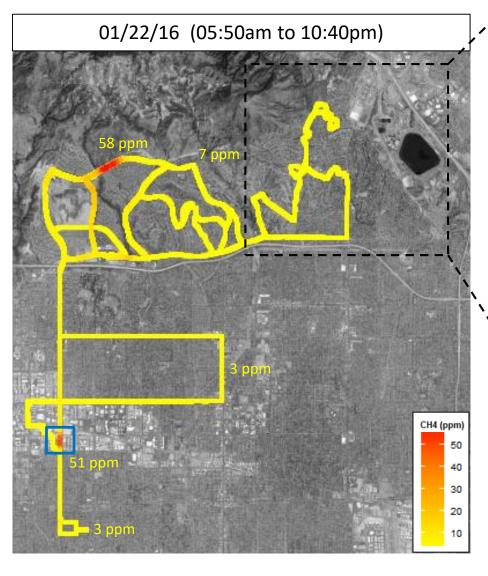


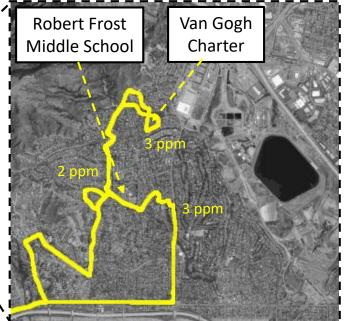
• Methane levels on Reseda Blvd and 0.6 mi West of Cantara Elementary School were slightly above background level (3-4 ppm)



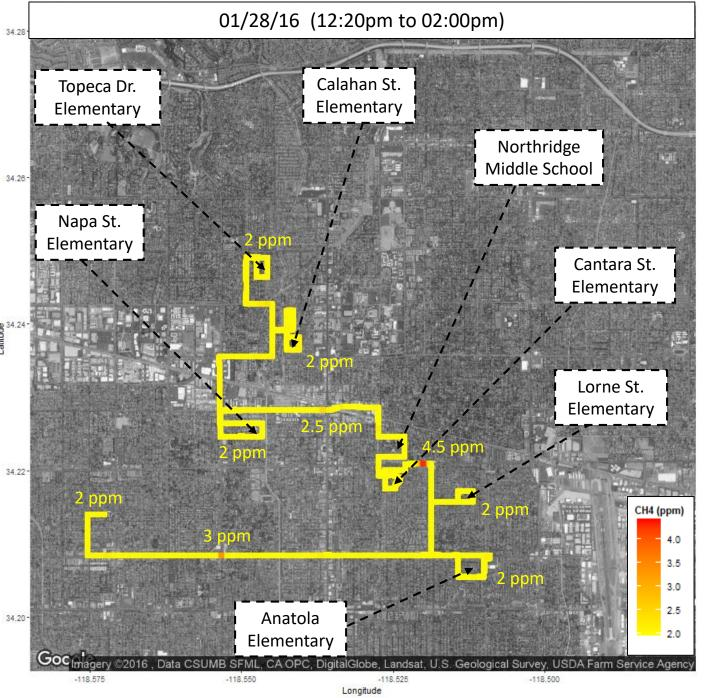


- Winds were blowing from the North
- The highest methane levels (up to 39 ppm) were recorded on Sesnon Blvd; here no smell of mercaptan was detected
- Methane concentrations near and around Van Gogh Charter School (Granada Hills) were close to background
- Elevated methane concentrations (30-35 ppm) were measured in Winnetka near Mason Ave. and Nordhoff St. These elevated concentrations are probably not related to natural gas emissions from Aliso Canyon





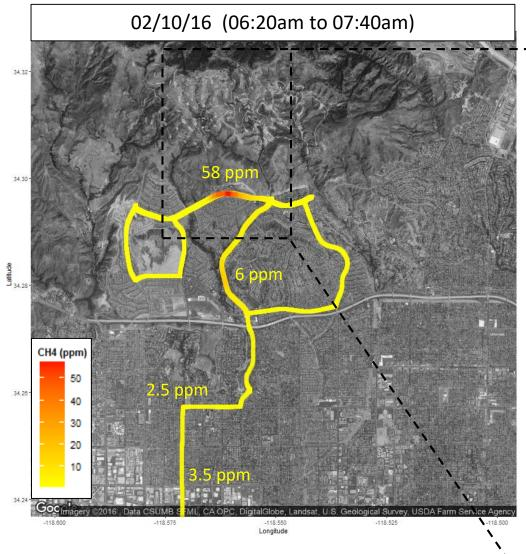
- Winds were calm and blowing from North / North-East
- The highest methane levels (up to 58 ppm) were recorded on Sesnon Blvd; here no smell of mercaptan was detected
- Methane concentrations near and around Van Gogh Charter School (Granada Hills) and Robert Frost Middle School (Granada Hills) were close to background
- Elevated methane concentrations (up to 51 ppm) were measured in Winnetka near Mason Ave. and Nordhoff St. These elevated concentrations are probably not related to natural gas emissions from Aliso Canyon



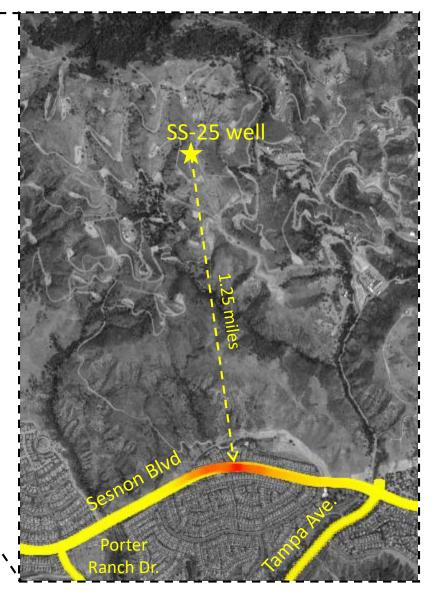
- Winds were calm
- Methane concentrations near and around several schools in the Northridge, Reseda, and Lake Balboa area were close to background (2 ppm)
- Slightly elevated methane levels (up to 4.5 ppm) were measured for short periods of time while driving on surface streets

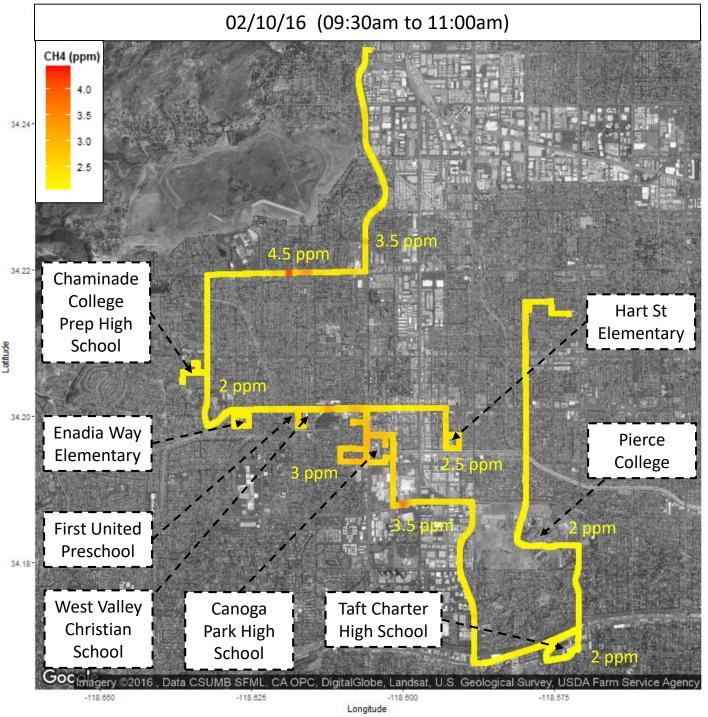
## 01/29/16 (07:30am to 08:20pm) CH4 (ppm) 30 20 10

- Winds were calm
- The highest methane concentrations (42 ppm) were measured in Winnetka near Mason Ave. and Nordhoff St. These elevated concentrations are probably not related to natural gas emissions from Aliso Canyon

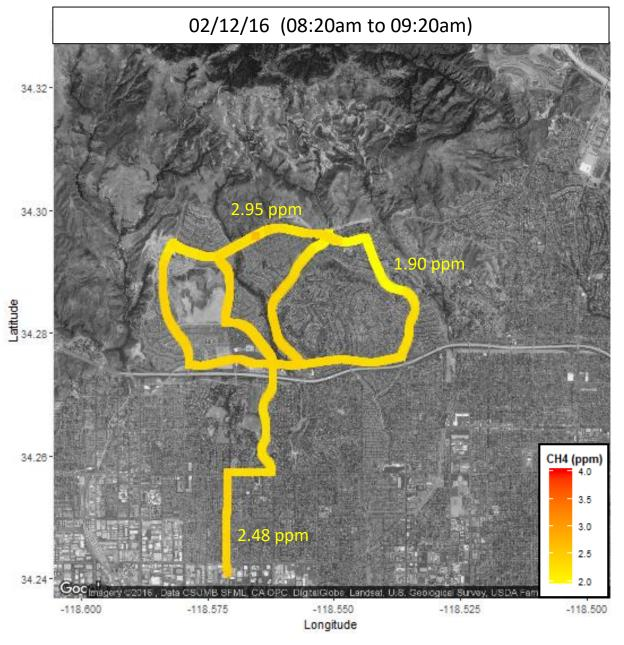


- Winds were strong and blowing from the North
- The highest methane concentrations (up to 58 ppm) were measured on Sesnon Blvd near High Glen Way, where one of South Coast AQMD monitoring trailer is located; the smell of mercaptan was quite pronounced
- Increased methane levels were also measured on Tampa Ave.

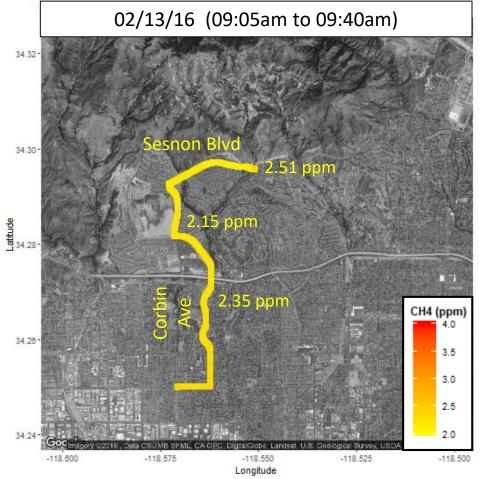




- Winds were blowing from the North
- Methane concentrations near and around several schools in Canoga Park and Woodland Hills were close to background
- Slightly elevated methane levels (up to 4.5 ppm) were measured for short periods of time while driving on surface streets

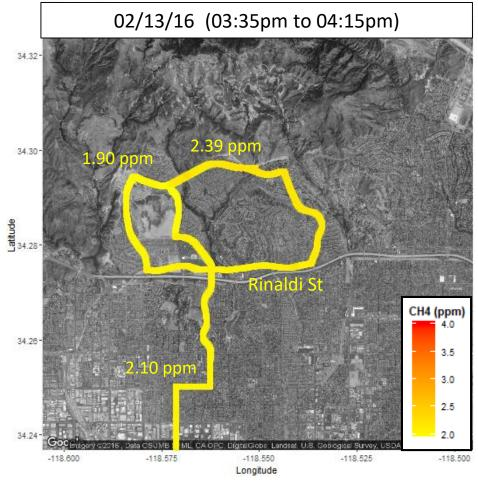


- Winds were calm and blowing from the North
- Methane levels south of Sesnon Blvd. and around Porter Ranch have decreased substantially since well SS25 has been capped
- The average methane concentration measured in the Porter Ranch and Northridge areas was 2.18 ppm; the maximum methane level (2.95 ppm) was recorded on Sesnon Blvd

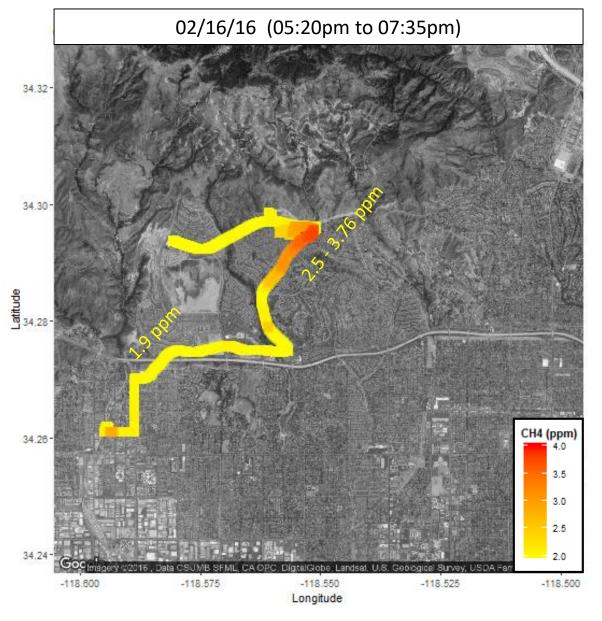




• The average methane concentration recorded during this short survey was 2.16 ppm; the maximum methane level (2.51 ppm) was measured on Sesnon Blvd



- Winds were blowing from the North
- The average methane concentration measured in the Porter Ranch and Northridge areas was 2.04 ppm; the maximum methane level (2.39 ppm) was recorded on Sesnon Blvd
- Overall, methane levels in Porter Ranch have decreased substantially since well SS25 has been capped



- Overall, methane levels in the Porter Ranch area have decreased substantially since well SS25 has been capped
- However, methane concentrations on Tampa Ave. and south of Sesnon Blvd. were significantly higher than background

