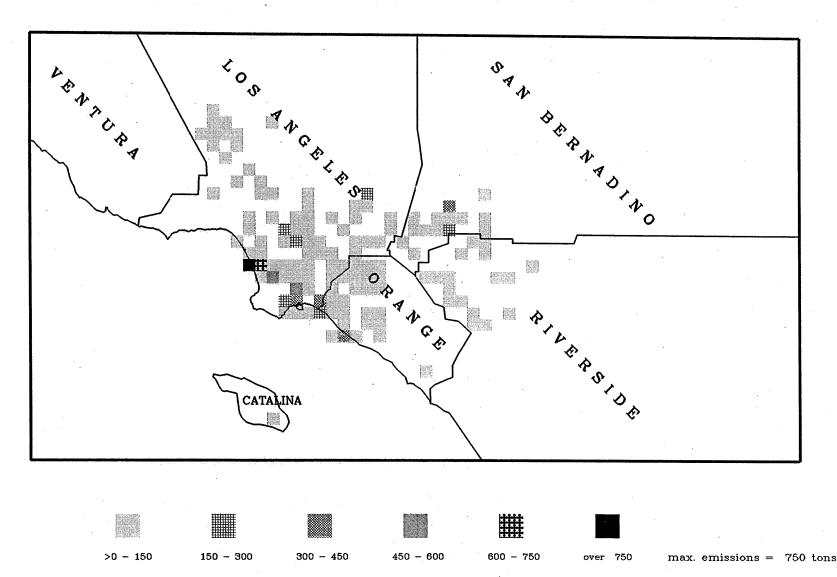


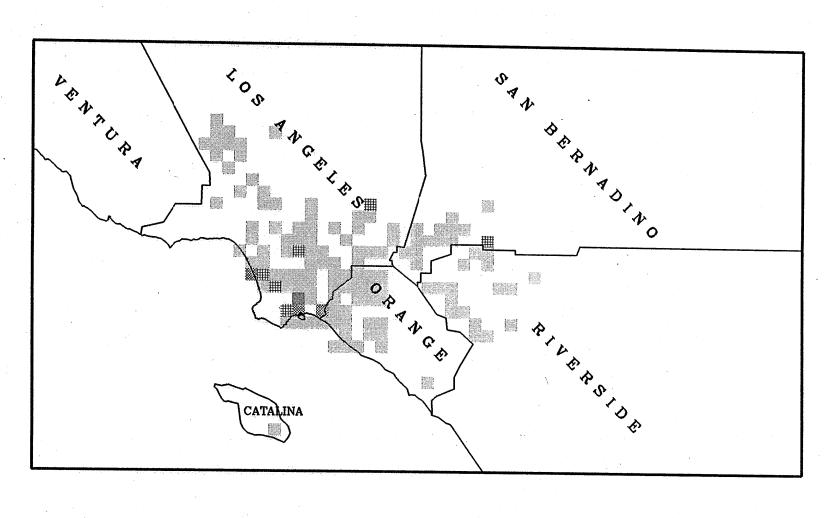
### RECLAIM Annual Report Quarterly Emission Maps Compliance Year 2001

# APPENDIX F QUARTERLY NOx EMISSION MAPS

Certified NOx Emissions (Tons) from 01/2001 to 03/2001



Certified NOx Emissions (Tons) from 04/2001 to 06/2001









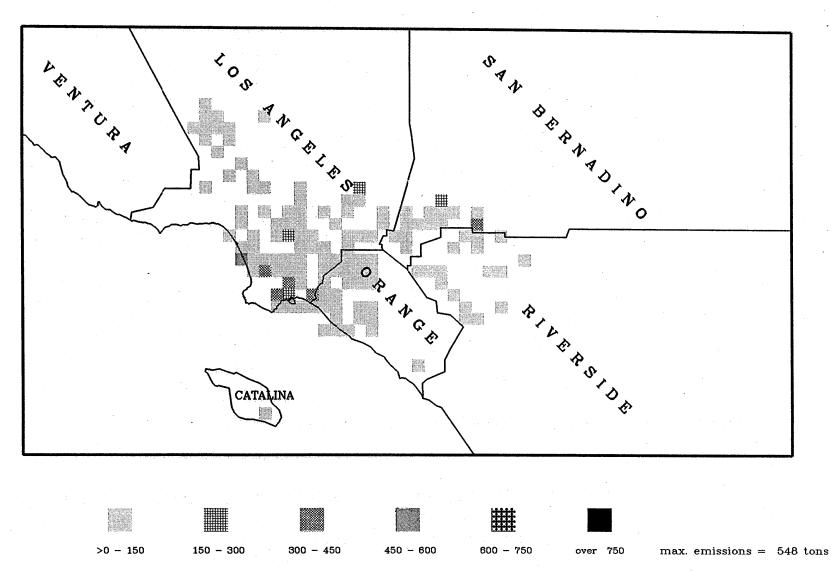




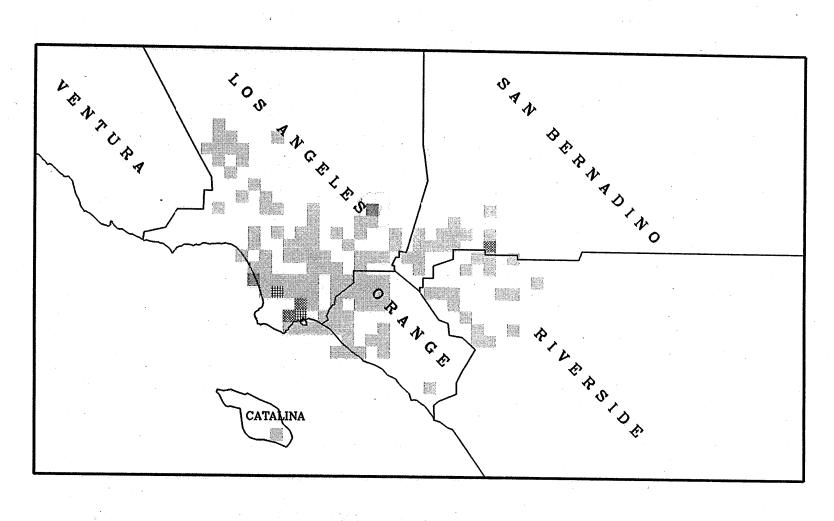


max. emissions = 567 tons

Certified NOx Emissions (Tons) from 07/2001 to 09/2001



Certified NOx Emissions (Tons) from 10/2001 to 12/2001









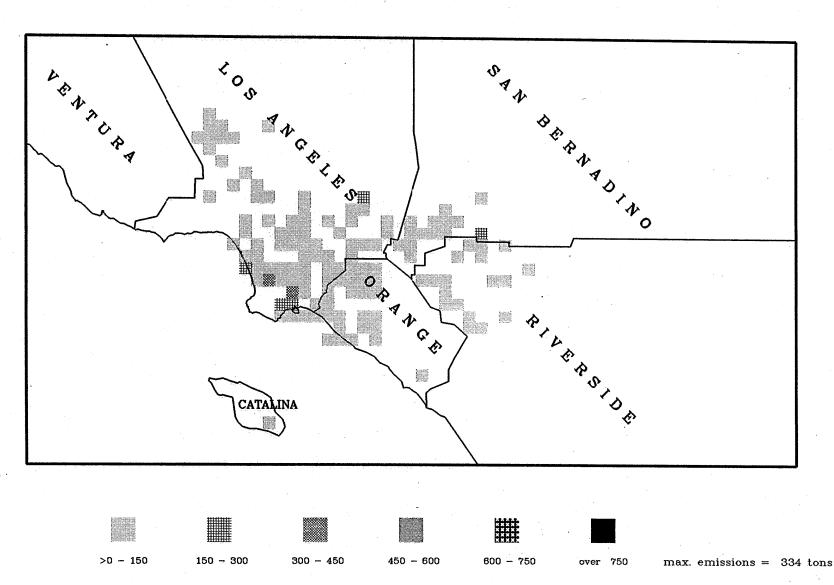




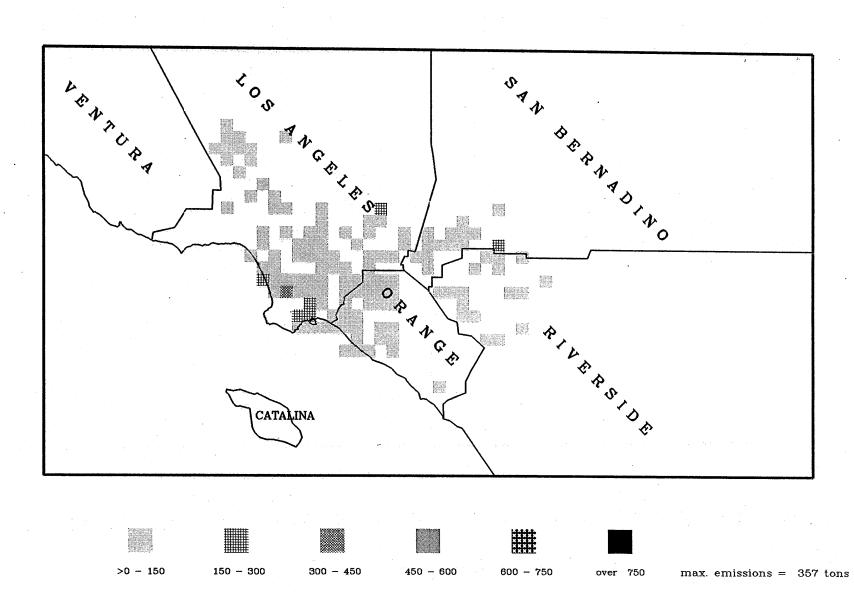


max. emissions = 550 tons

Certified NOx Emissions (Tons) from 01/2002 to 03/2002

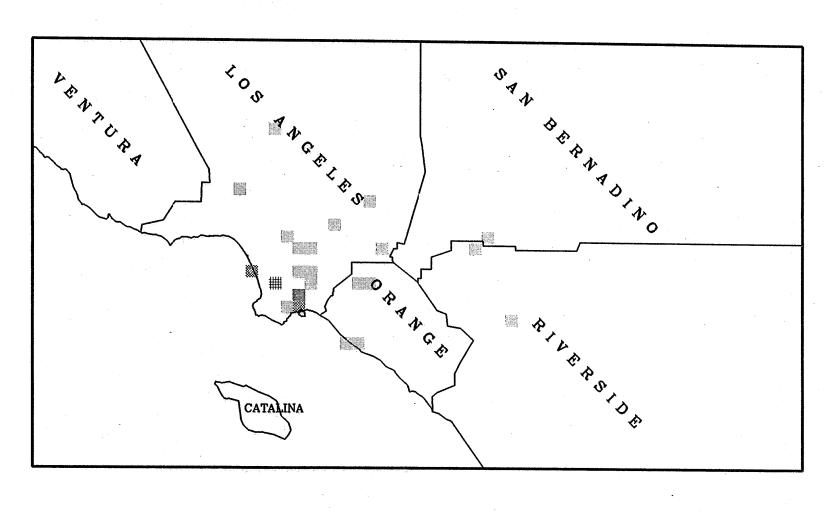


Certified NOx Emissions (Tons) from 04/2002 to 06/2002



#### APPENDIX G QUARTERLY SOX EMISSION MAPS

Certified SOx Emissions (Tons) from 01/2001 to 03/2001







150 - 300



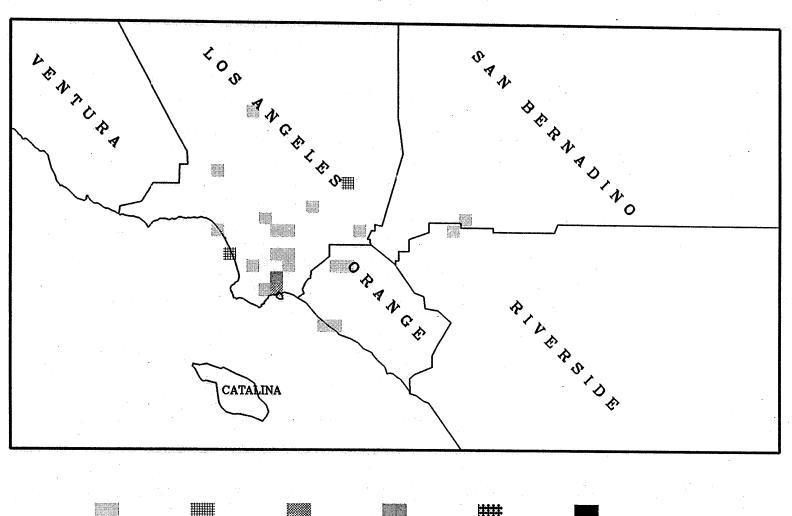






max. emissions = 523 tons

Certified SOx Emissions (Tons) from 04/2001 to 06/2001









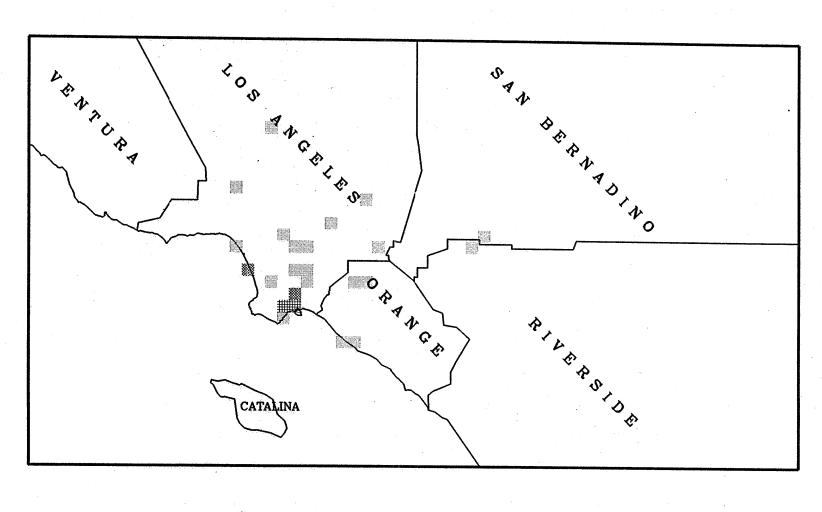






max. emissions = 502 tons

Certified SOx Emissions (Tons) from 07/2001 to 09/2001





>0 - 150





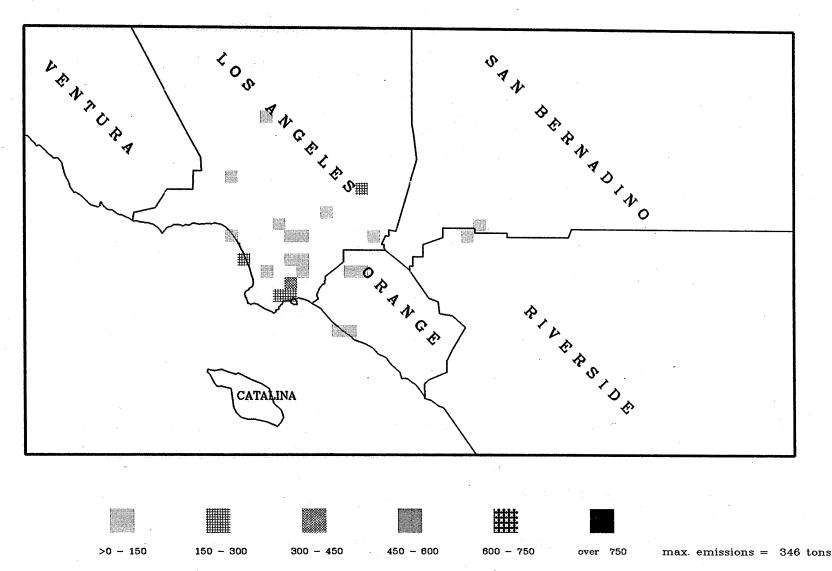




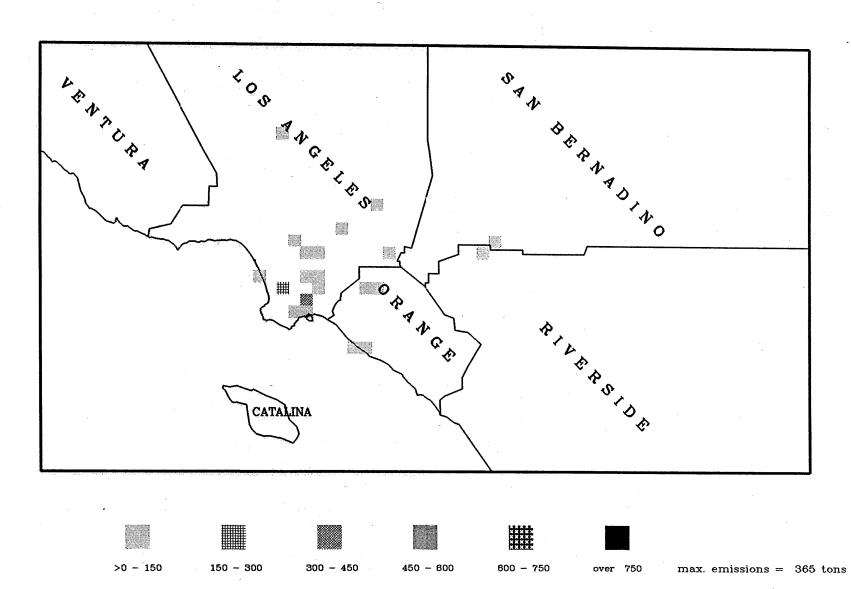


750 max. emissions = 348 tons

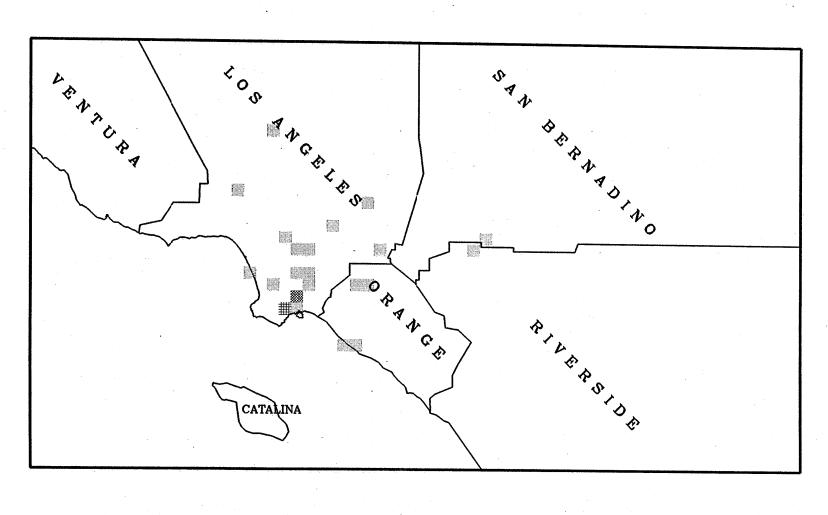
Certified SOx Emissions (Tons) from 10/2001 to 12/2001



Certified SOx Emissions (Tons) from 01/2002 to 03/2002



Certified SOx Emissions (Tons) from 04/2002 to 06/2002















>0 - 150

150 - 300

300 - 450

450 - 600

600 - 750

over 750

max. emissions = 433 tons