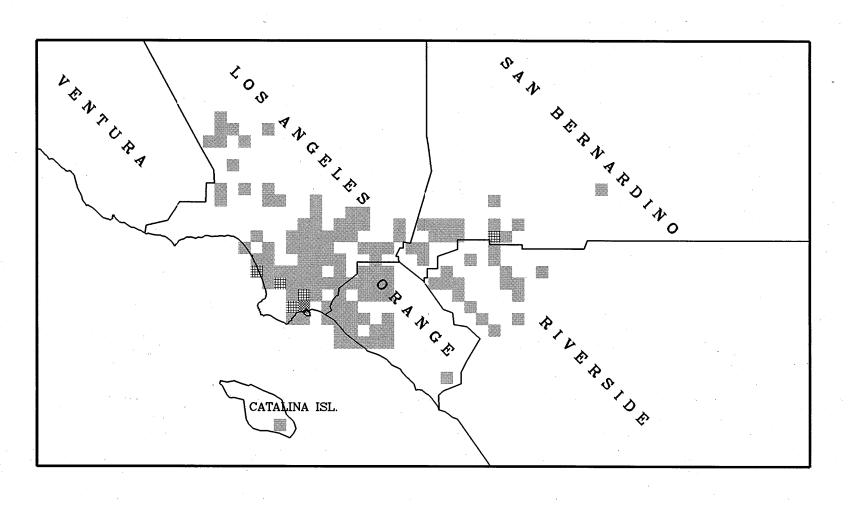


RECLAIM Annual Report Quarterly Emission Maps Compliance Year 2005

APPENDIX G QUARTERLY NOX EMISSION MAPS

Certified NOx Emissions (Tons) from 01/2005 to 03/2005









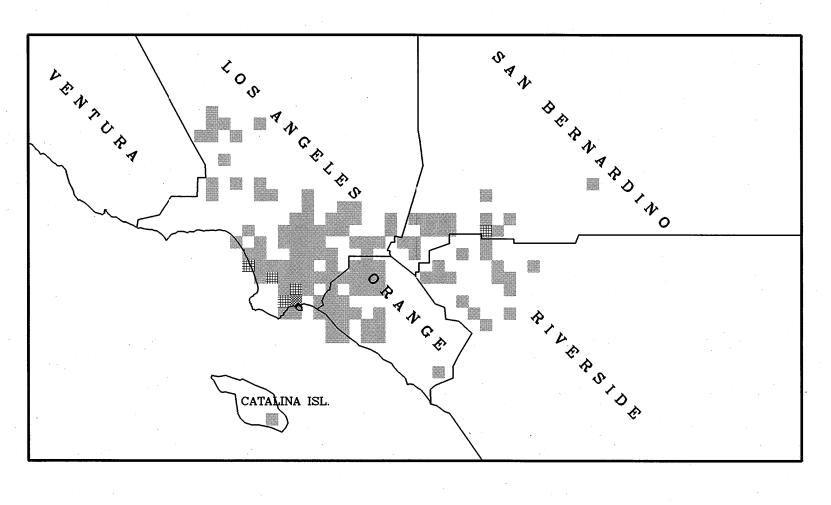






- 750 over 7

Certified NOx Emissions (Tons) from 04/2005 to 06/2005









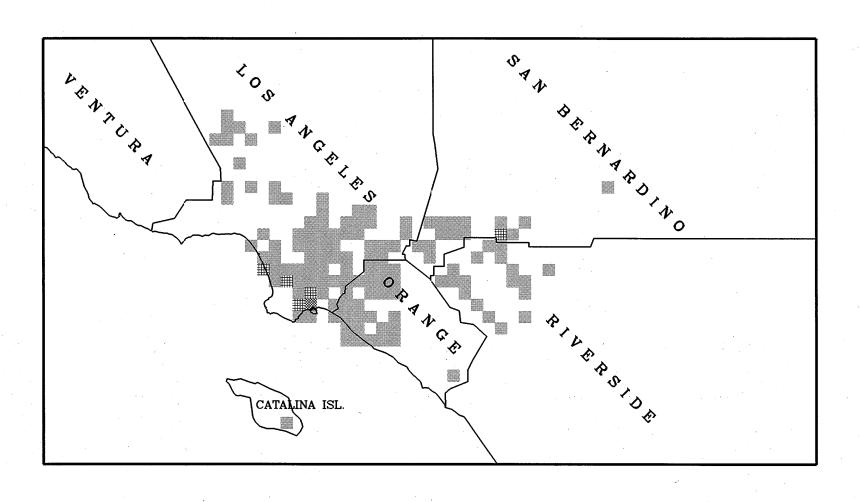






max. emissions = 331 tons

Certified NOx Emissions (Tons) from 07/2005 to 09/2005















150 - 300

000 450

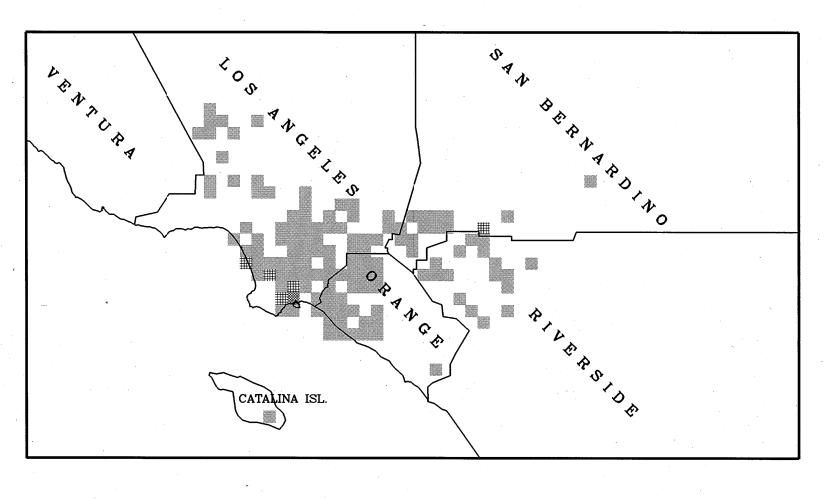
450 - 600

600 - 750

over 750

max. emissions = 355 tons

Certified NOx Emissions (Tons) from 10/2005 to 12/2005









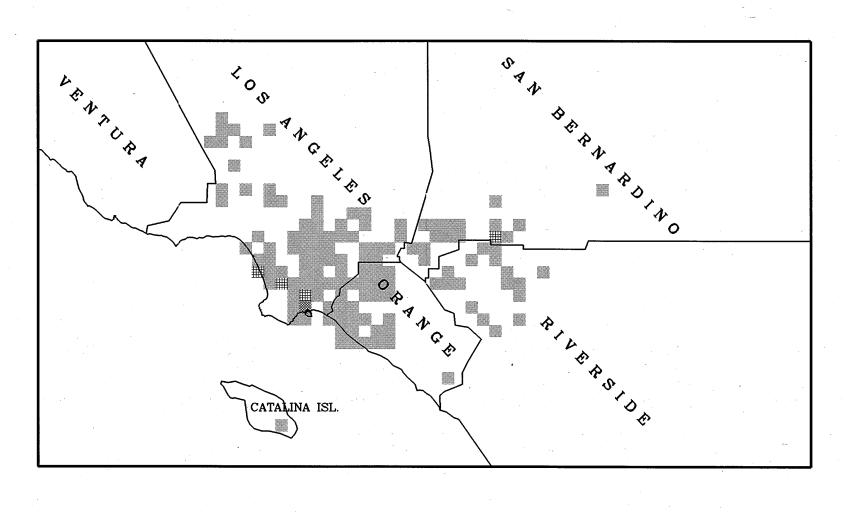






750 max. emissions = 377 tons

Certified NOx Emissions (Tons) from 01/2006 to 03/2006









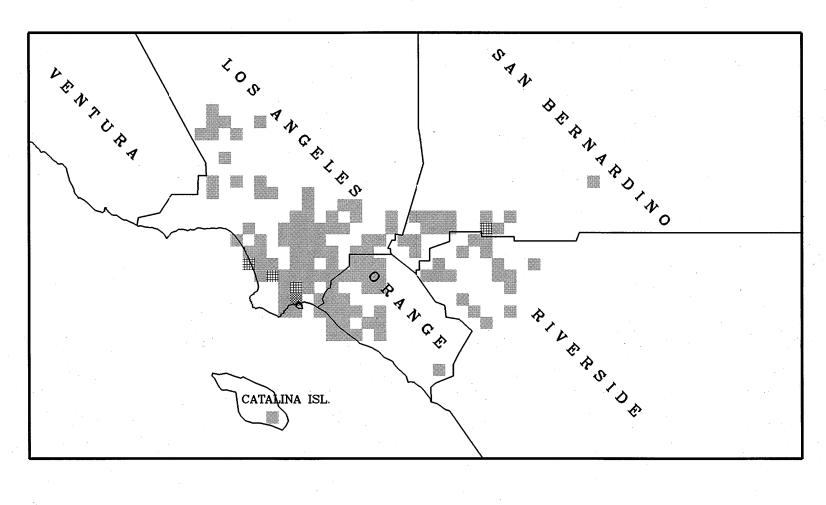






max. emissions = 345 tons

Certified NOx Emissions (Tons) from 04/2006 to 06/2006















150 - 300 300 - 450 450

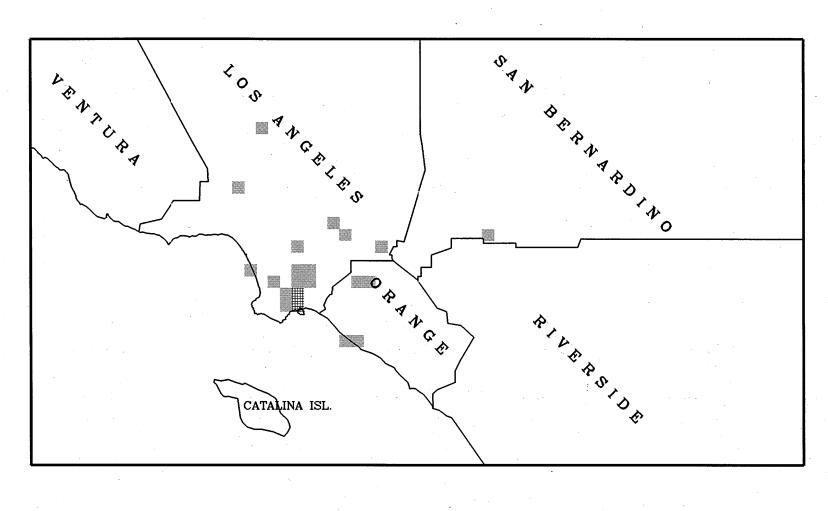
0 - 750

over 750

max. emissions = 327 tons

APPENDIX H QUARTERLY SOX EMISSION MAPS

Certified SOx Emissions (Tons) from 01/2005 to 03/2005





>0 - 150



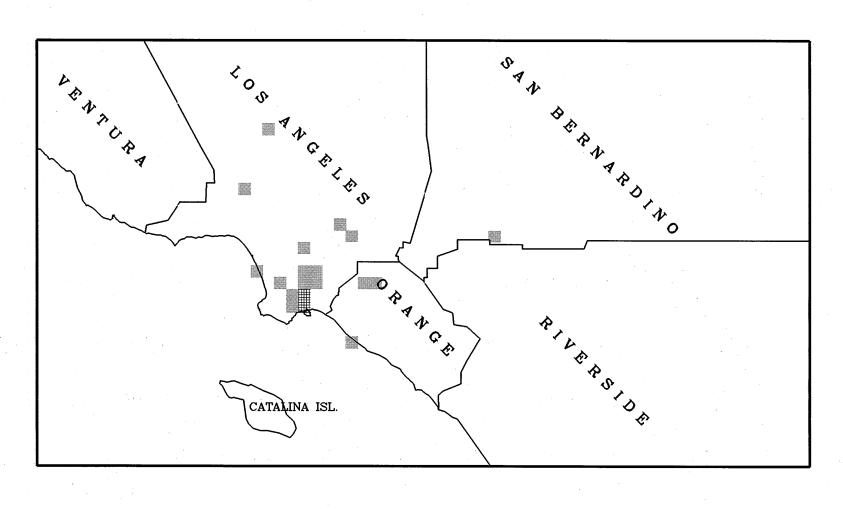








Certified SOx Emissions (Tons) from 04/2005 to 06/2005







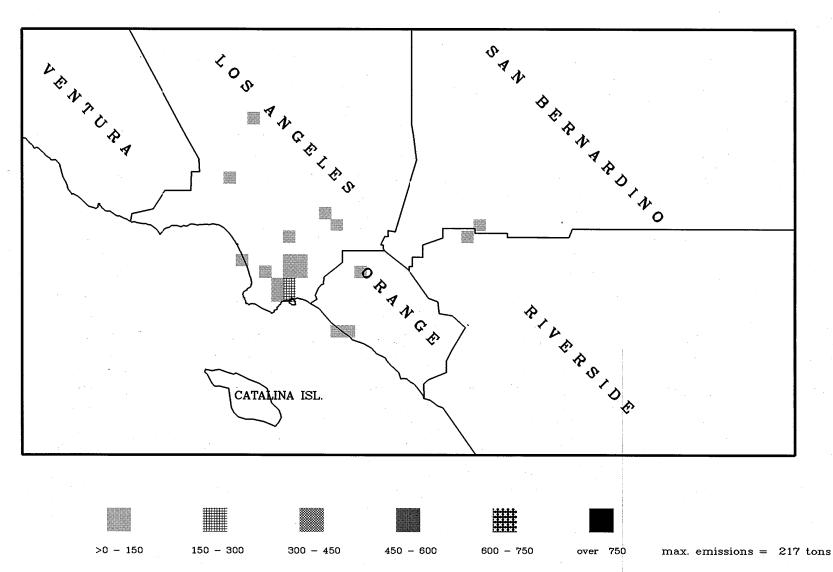






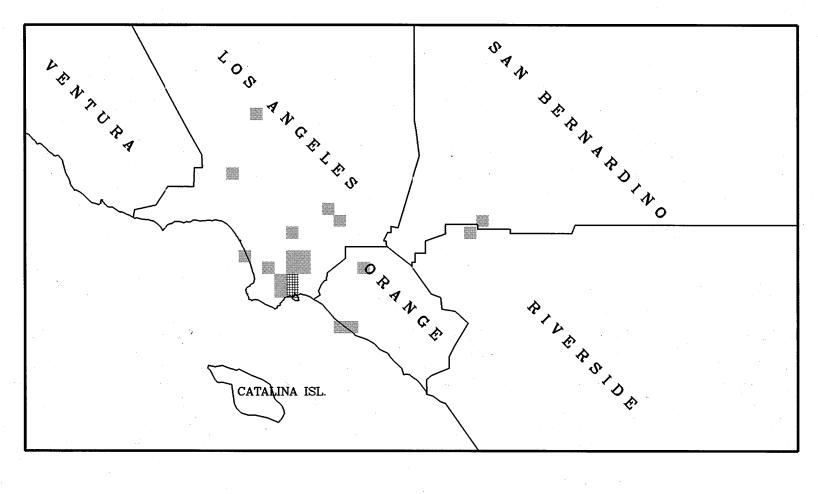
max. emissions = 188 tons

Certified SOx Emissions (Tons) from 07/2005 to 09/2005




Generated on 12/27/2006

Certified SOx Emissions (Tons) from 10/2005 to 12/2005









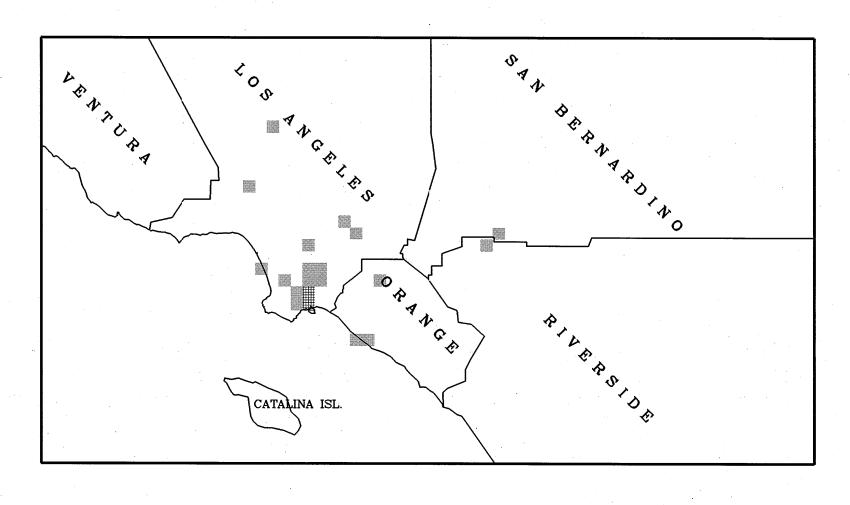






max. emissions = 202 tons

Certified SOx Emissions (Tons) from 01/2006 to 03/2006















max. emissions = 268 tons

Certified SOx Emissions (Tons) from 04/2006 to 06/2006

