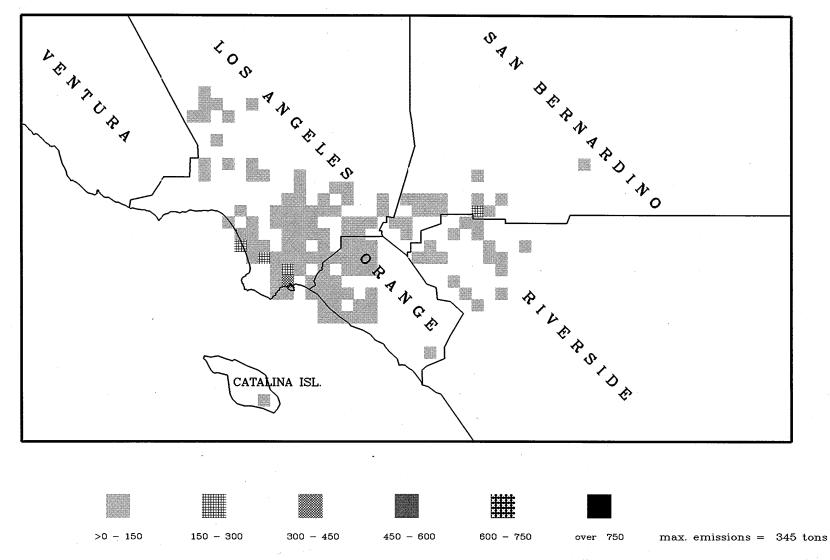


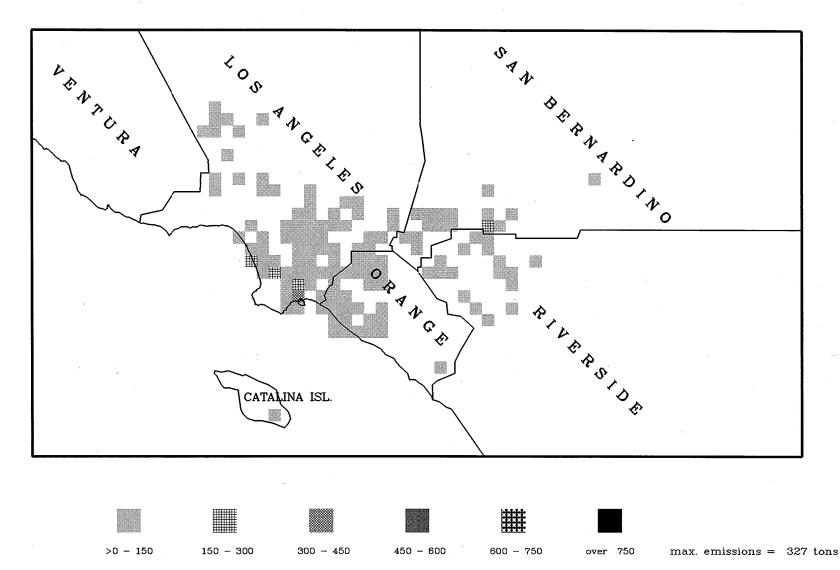
**RECLAIM Annual Report Quarterly Emission Maps Compliance Year 2006** 

#### APPENDIX F QUARTERLY NOX EMISSION MAPS

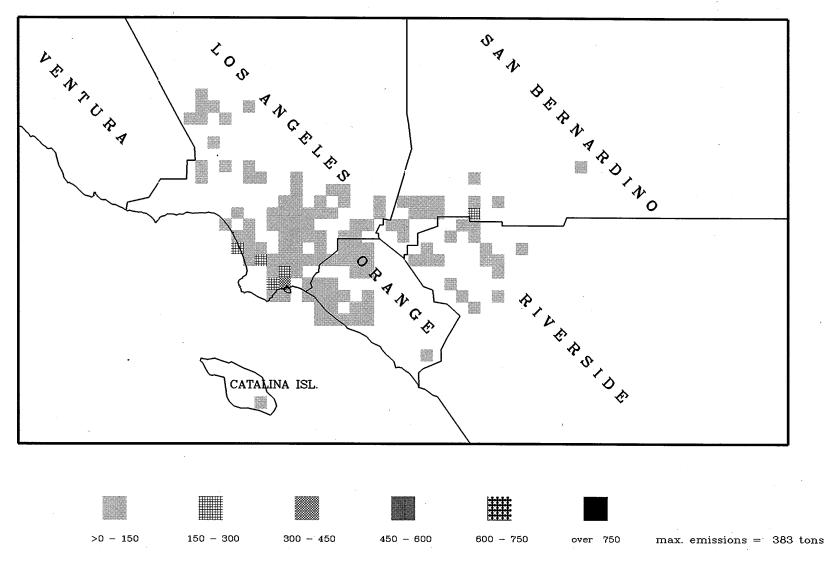
Certified NOx Emissions (Tons) from 01/2006 to 03/2006



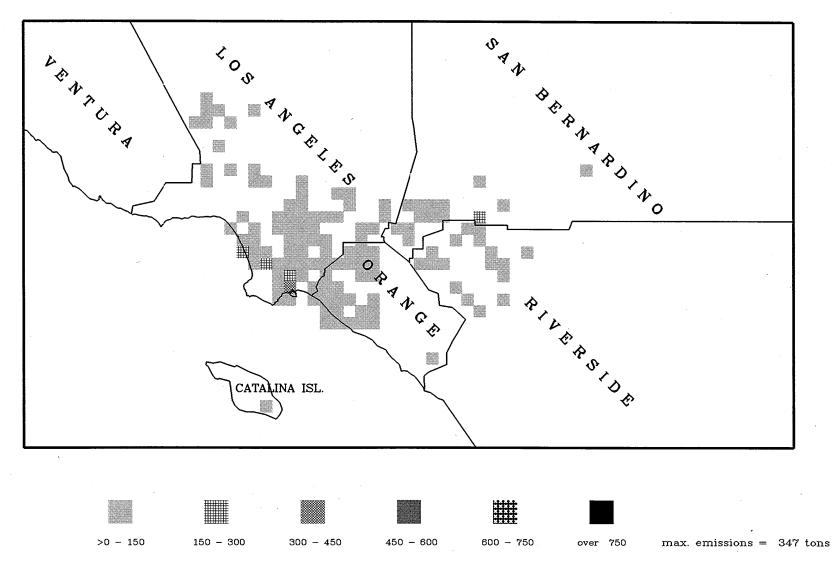
Certified NOx Emissions (Tons) from 04/2006 to 06/2006



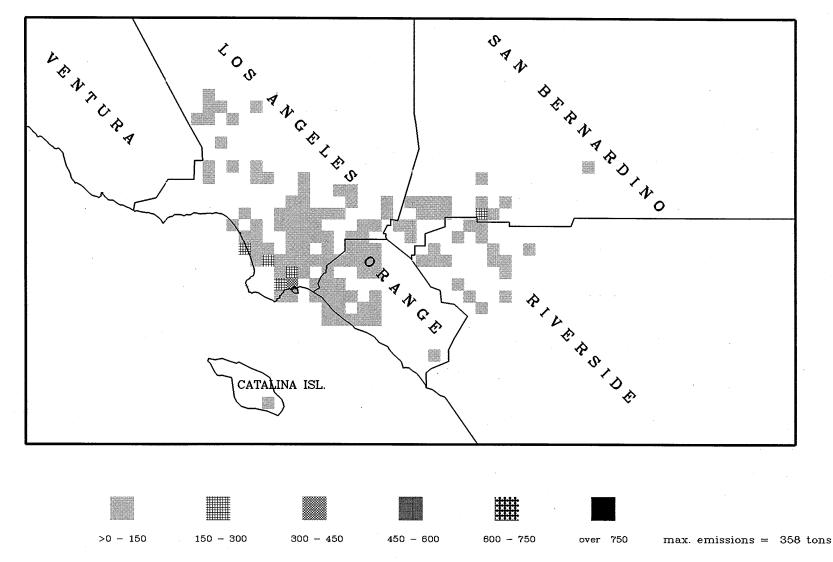
Certified NOx Emissions (Tons) from 07/2006 to 09/2006



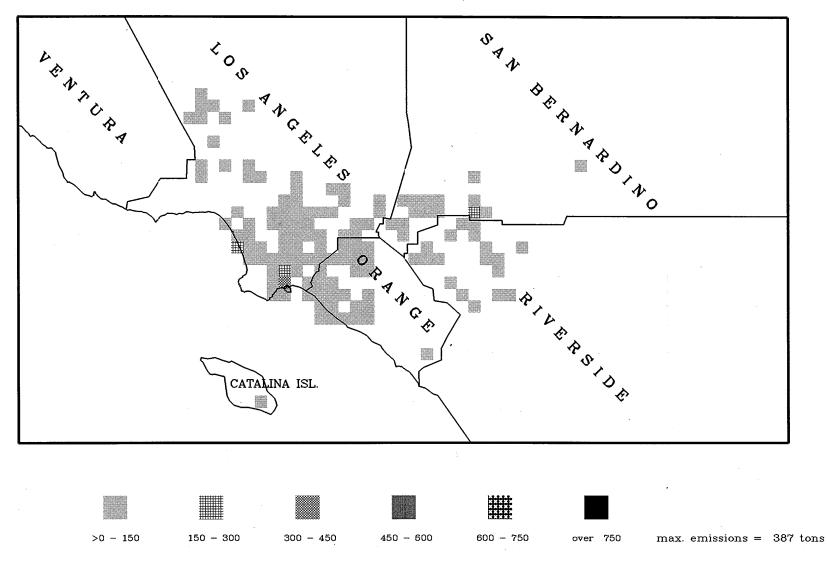
Certified NOx Emissions (Tons) from 10/2006 to 12/2006



Certified NOx Emissions (Tons) from 01/2007 to 03/2007

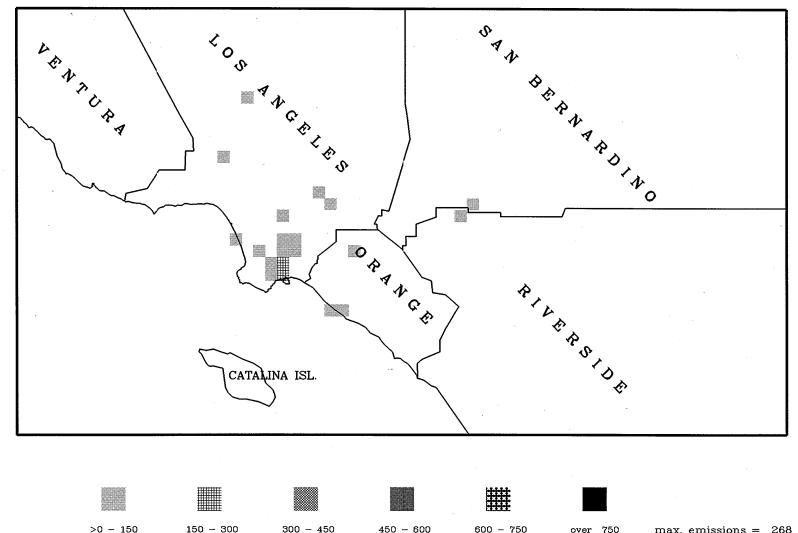


Certified NOx Emissions (Tons) from 04/2007 to 06/2007



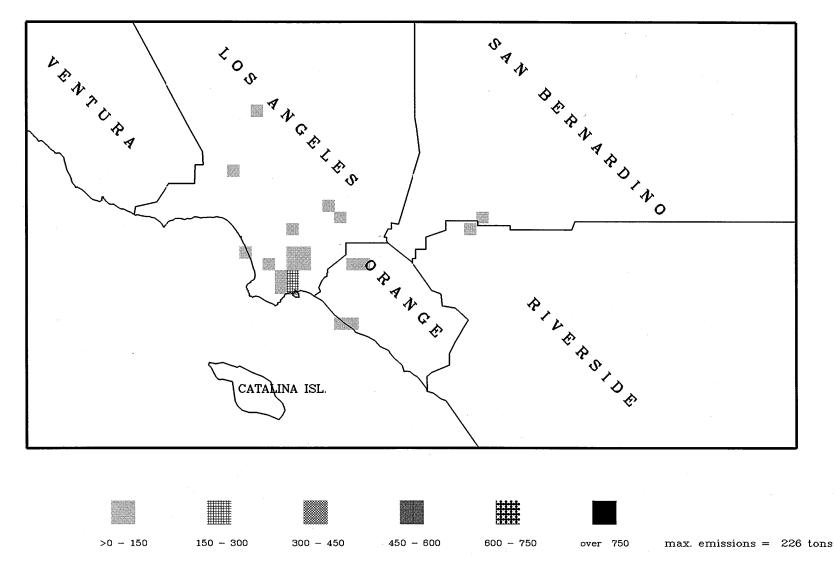
#### APPENDIX G QUARTERLY SOX EMISSION MAPS

Certified SOx Emissions (Tons) from 01/2006 to 03/2006

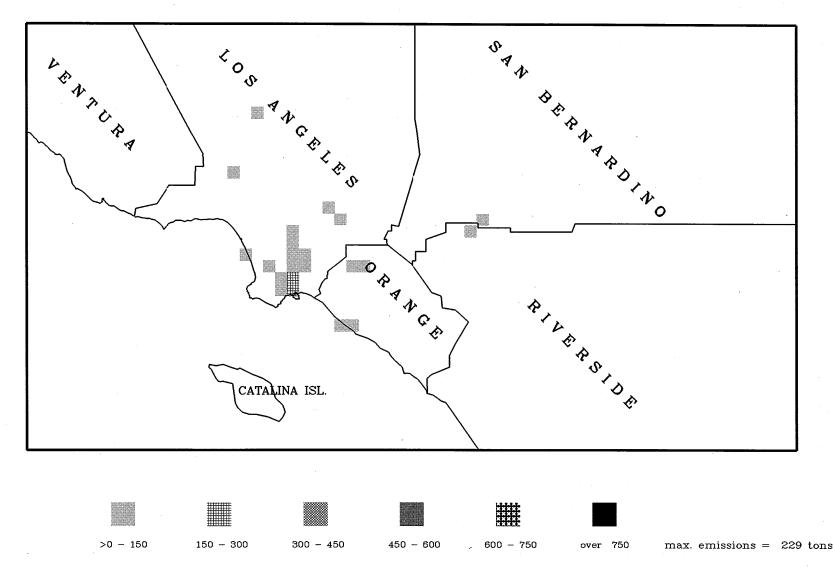


max. emissions = 268 tons

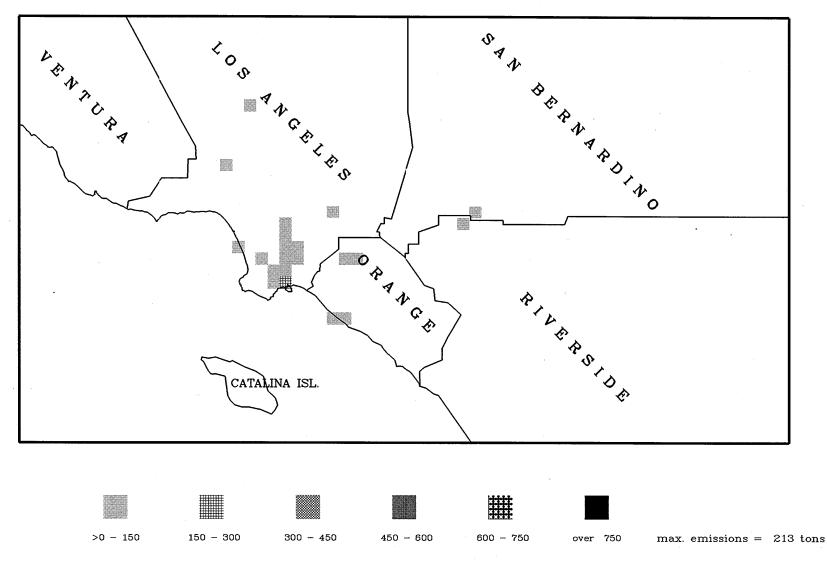
Certified SOx Emissions (Tons) from 04/2006 to 06/2006



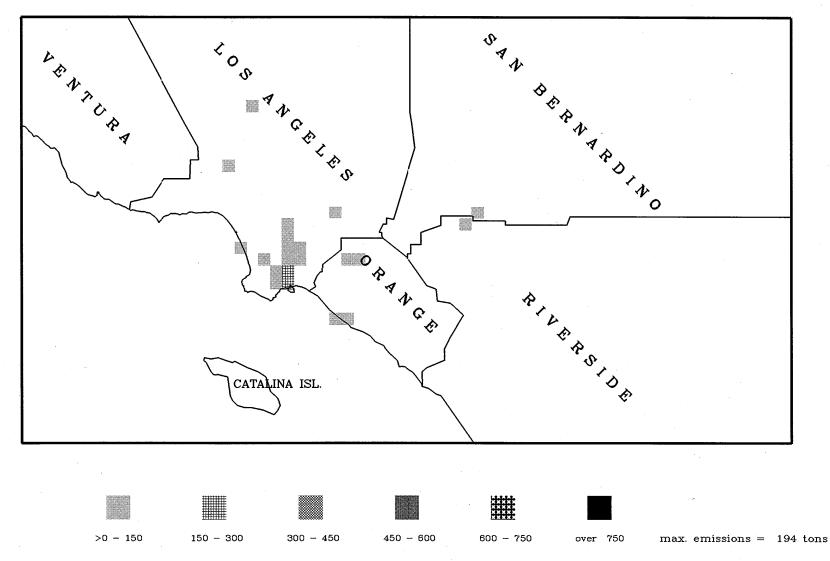
Certified SOx Emissions (Tons) from 07/2006 to 09/2006



Certified SOx Emissions (Tons) from 10/2006 to 12/2006



Certified SOx Emissions (Tons) from 01/2007 to 03/2007



Certified SOx Emissions (Tons) from 04/2007 to 06/2007

