# Air Monitoring in the Boyle Heights Area

Philip M. Fine, Ph.D.

Planning and Rules Manager

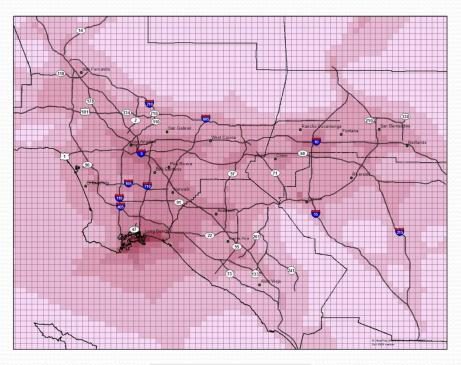
South Coast Air Quality Management District

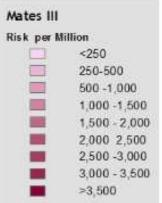
Clean Communities Plan Meeting
January 24, 2012
Boyle Heights

# **Background**

- Boyle Heights is an area surrounded by busy freeways, dense surface streets, and goods movement activities
- Bordered by heavy industrial areas such as the city of Vernon, where Exide Technologies and several rendering plants are located
- Concern among local residents and community groups about increased levels of pollution from vehicles and industrial sources

# Background - MATES III



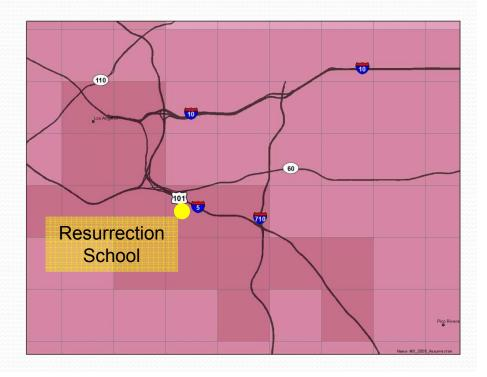


# Model Estimated Carcinogenic Risk (risk/million)

• Resurrection School: 1713

Los Angeles (N Main Street): 1404

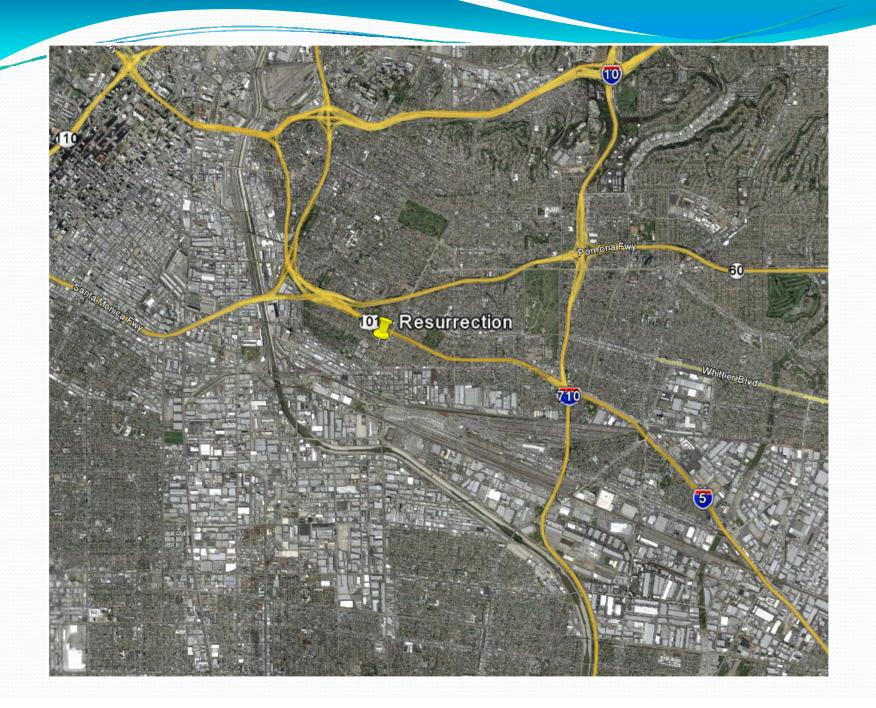
• Rubidoux (Mission Blvd): 927





# **AQMD Study**



- Air toxics monitoring at Resurrection Catholic School between April 2009 and May 2010
- Data compared to Central Los Angeles and Rubidoux monitoring stations during the same time period
- Long-term exposure study
- Final Report is being prepared



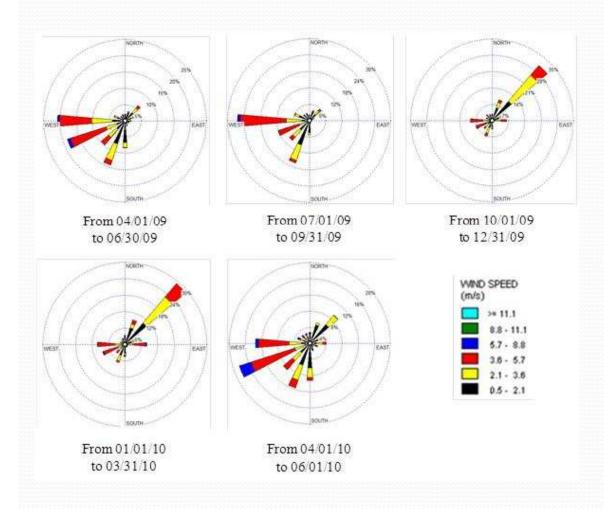




#### **Pollutants Measured**

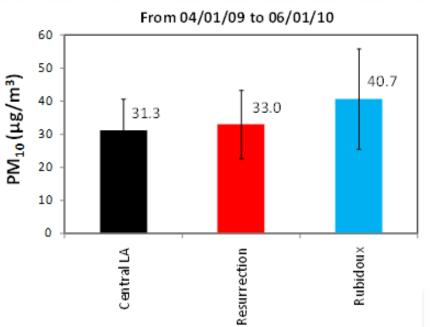
- "MATES" type monitoring at all three stations included:
  - •PM<sub>10</sub> mass
  - •PM<sub>2.5</sub> mass
  - •PM<sub>2.5</sub> Elemental Carbon (Indicator of diesel PM)
  - Hexavalent Chromium (Cr6+)
  - Lead and other trace metals
  - Air toxic gases (VOCs and Carbonyls)
  - Continuous Black Carbon (BC)
  - Wind Direction and Speed
- All integrated samples were collected on a 1-in-6 day schedule

#### **Wind Patterns**



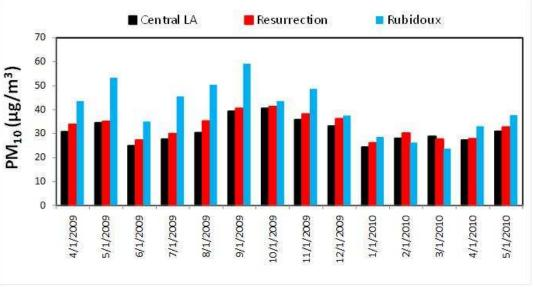
- The warmer months showed a typical onshore winds
- Colder fall and winter conditions showed fairly strong "Santa Ana" winds coming from north-east

## Results: PM<sub>10</sub>

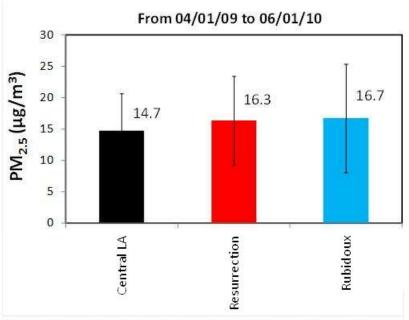


 PM<sub>10</sub> levels never exceeded the Federal standard PM<sub>10</sub> (150 μg/m<sup>3</sup>) at Resurrection or other sites

- Resurrection very similar to Central LA, and less than Rubidoux
- Monthly patterns very similar at Resurrection and Central LA

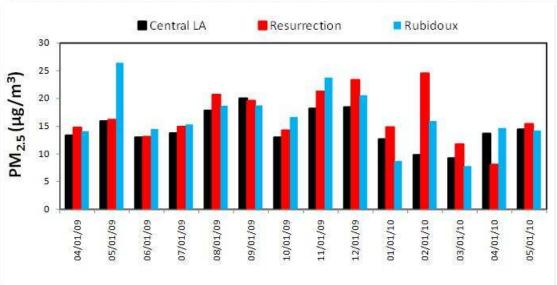


# Results: PM<sub>2.5</sub>

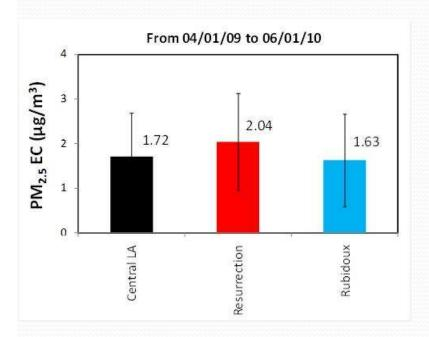


- Average PM<sub>2.5</sub> concentrations are slightly above the annual Federal standard (15 μg/m³) at Resurrection
- Daily PM<sub>2.5</sub> levels at Resurrection exceeded the daily Federal standard (35 μg/m³) on two days

- Resurrection higher than Central LA, lower than Rubidoux.
   Emissions from motor vehicles, industrial facilities, and other local sources can contribute
- Different sampling method at Resurrection known to read higher

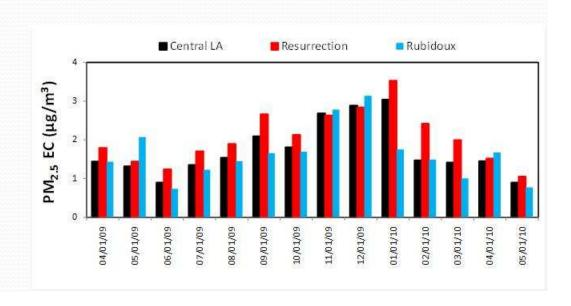


# Results: Elemental Carbon (Diesel PM)

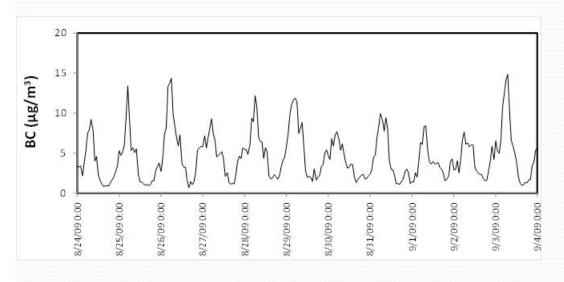


- Higher EC concentrations were measured at the Resurrection School
- May reflect the close proximity to the nearby road and the I-5 (about 5% diesel trucks)
- Levels are not unusual for urban areas in Los Angeles (MATES III)

- EC is currently not a regulated pollutant
- Diesel PM is considered to be an air toxic with associated cancer risk

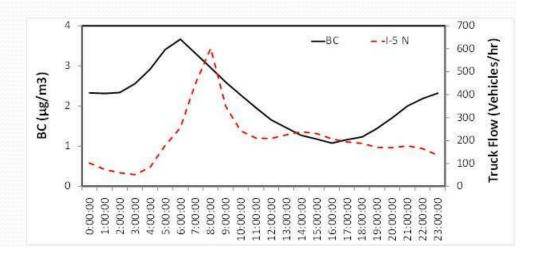


# Results: Black Carbon (Diesel PM)

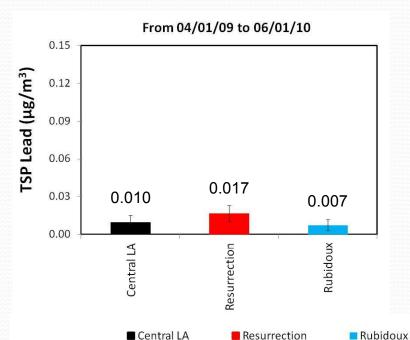


- Black Carbon is similar to Elemental Carbon and is another indicator of diesel PM
- Daily pattern shows morning peaks when air is calm and traffic is high

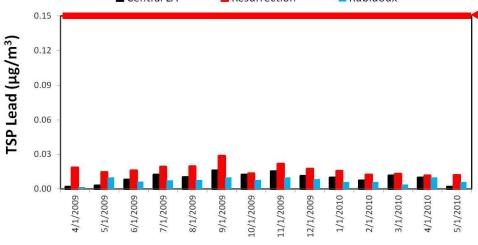
 Black Carbon is also not currently a regulated pollutant



#### Results: Lead



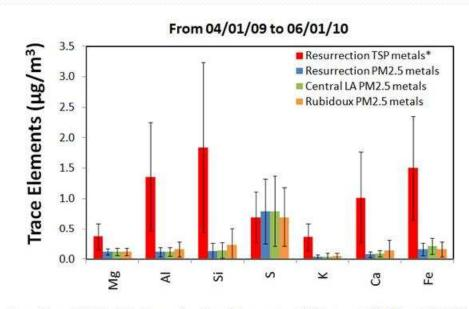
- Highest lead levels measured at Resurrection
- Possibly an influence from Exide Technologies, but wind rarely blows in that direction
- Could be direct emissions or re-suspension of historically deposited particles
- Higher days do not correspond to higher days at Exide



#### Federal std (3 month average)

 All concentrations measured at the three monitoring sites were well below the current Federal standard for lead (0.15 μg/m³ over 3-months)

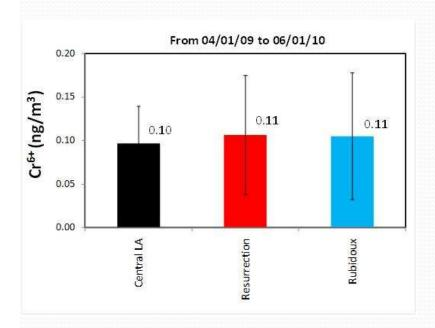
#### **Results: Trace Elements**



\*Trace Element TSP data at the Resurrection School site are only available between 04/01/11 and 03/27/11

- The spatial distribution of each trace element was quite uniform across all sampling stations
- Sulfur was the most abundant metal in the collected PM<sub>2.5</sub> samples
- Overall, the temporal profile of the trace elements measured during this study is variable (not shown)

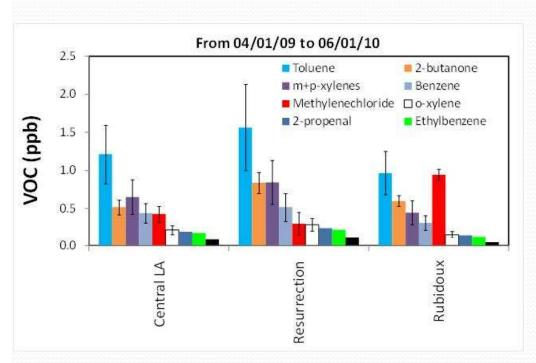
### **Results: Hexavalent Chromium**



- Similar study average Cr6+ concentrations at all three sites
- Equivalent to urban background
- Highly variable temporal pattern

 All Cr6+ concentrations measured during this study are similar or below those observed by AQMD during other measurement studies conducted in the South Coast Air Basin (e.g. MATES III)

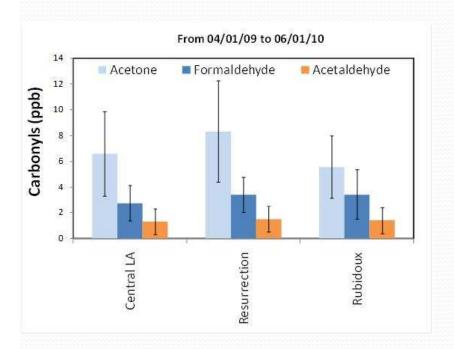
#### Results: VOCs



- Gaseous emissions from motor-vehicles is likely to be the predominant source of these VOCs
- Slightly higher levels of some VOCs at Resurrection may be due to the close proximity of this site to the I-5 and other highly trafficked surface streets
- The potential contribution of emissions from nearby industrial facilities cannot be excluded

•The VOC concentration was generally higher during the colder months, consistent with typical seasonal changes in meteorological conditions

## **Results: Carbonyls**



 The average concentrations of these carbonyl compounds at Resurrection were comparable to those recorded at the Central Los Angeles and Rubidoux stations and followed a similar seasonal pattern

Mostly affected by motor-vehicle emissions and proximity to local streets

#### Conclusions

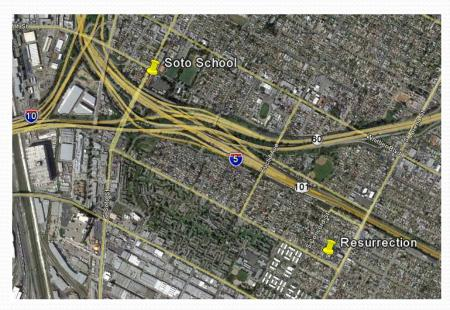
- The Resurrection School site experiences air pollutant concentrations that are typical of other urban areas of Los Angeles dominated by mobile source emissions
- Atmospheric concentrations of mobile source pollutants are slightly higher due to very close proximity of roadways (i.e diesel trucks, gasoline vehicles)
- Lead concentrations were higher at Resurrection than in Central Los Angeles and Rubidoux, but well below the Federal standard (0.15 μg/m³). Cannot rule out an influence from Exide Technologies, but other historical sources are more likely

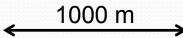
## Other Boyle Heights Monitoring Studies

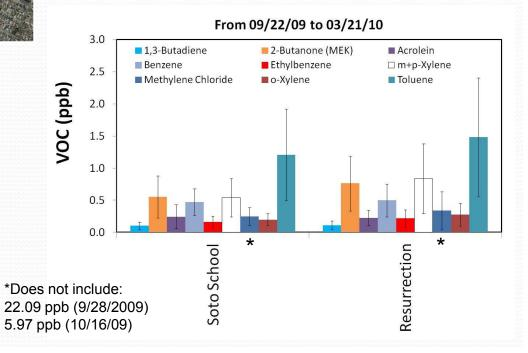
- U.S. EPA School Air Toxics Study
  - •EPA study design, laboratory analyses, data assessment, and reporting
  - AQMD assisted with site set-up and sample deployment
  - Three schools in South Coast Basin
    - Felton Elementary (Lennox)
    - Santa Anita Christian Academy (El Monte)
    - Soto Street Elementary (Boyle Heights)
  - •Summer 2009 to Early 2010, minimum of ten samples
  - •Limited sampling for targeted air toxics, did not include diesel PM
  - •Findings consistent with AQMD studies for the pollutants measured
  - •Results and reports can be found at:

http://www.epa.gov/schoolair/

## **Results: VOCs**







## Other Boyle Heights Monitoring Studies

- AQMD MATES II Microscale site
  - Location at 1100 Spence St.
  - One month of sampling in October 1998
  - •Results were similar to companion fixed site in Huntington Park
- CARB SB25 Community Air Toxics Monitoring
  - Hollenbeck Middle School
  - •Satellite sites at East Los Angeles Mathematics, Science, and Technology Center and Soto Street Elementary School for PM10 and PAH
  - •February 2001 to May 2002
  - •Mobile source influence found, results similar to companion sites at Burbank and Downtown LA
  - •Final report can be found at: http://www.arb.ca.gov/ch/reports/boyle\_hts\_SB25\_Report.pdf

# Other Boyle Heights Monitoring Studies

#### USC/UCLA Studies

- Mobile platform measurements
- •March July 2008
- Found higher ultrafine levels
- Not yet published

#### CARB

- •"Chase" experiments
- •June 2010
- Looking for high emitting vehicles
- Not yet published